

City of Dover, New Hampshire Master Plan Overview and Executive Summary March 06, 2013



Why Dover Has a Master Plan

Framework for Performance Excellence in Dover: A Systems Perspective







Master Plan 101

A Master Plan

- Is a set of statements about land use and development principles for the municipality with accompanying maps, diagrams, charts and descriptions to give legal standing to the implementation of ordinance and other measures of the Planning Board.
- Should lay out a physical plan which takes into account social and economic values describing how, why, when and where the community should build, rebuild and preserve.





50 Years of Master Planning

MP Years **Data Collection** 1963, Amendment 1978, 1988, **Monitor** Data Analysis 1998, 2000, 2007, Implementation 2009, **Community Vision** 2011, Select 2012, **Alternative** Preferred **Evaluation** Alternative And?



Chapters Of a Master Plan

- Vision (2012)*
- Land Use (2007)*
- Transportation (2000)
- Historic Resources (2000)
- Community Facilities (2009)
- Economic Development (2011)
- Natural Resources (2012)
- Utilities(2009)

In Place To Be Completed

- Housing (1998)
- Recreation (2009)
- Natural Hazards
- Implementation
- Community Design
- Neighborhood Plan
- Cultural Resources
- Regional Concern
- Energy
 * = Required Not Contemplated

vision



Public Involvement

Visioning	Land Use Analysis	Transportation	Recreation	Community	Conservation
Robert Carrier	Marcia Gasses	Reuben Hull	Robert Carrier	Facilities and	Samuel
Dana Lynch	Samuel Lingeman	Dana Lynch	Ronald A. Cole	Utilities	Chouinard
Jack Mettee	Linda Merullo	Jeff Mason	Cova Greig	Donald Andolina	Thomas Fargo
Jan Nedelka	Kirt Schuman	Art Mitchell	Carrie Keech	Bill Boulanger	William Hunt
Anne Ross	Beth Thompson	Dan Morris	Jan Nedelka	Bill Colbath	Anne Kotlus
Kirt Schuman	Britt Ulinski	Richard Proulx	Diana Schuman	Tom Humphrey	Barbara Lehocky
Alison Webb		John Scruton	Kirt Schuman	David Landry	Lee Skinner
		Steve Wells	Brian Wilson	Paul Vlasich	Dorothy Wagner





Do's and Don'ts

Do think of the Master Plan as:

- The community's vision
- A living/dynamic document
- A tool for managing growth
- A guide for capital spending
- The City's strategic plan

- Don't think of the Master Plan as:
 - Regulations
 - A static document
 - Funding
 - A burden
 - A place holder





Master Plan Layout

- Readability is important
 - Chapter text shall be no more than 50 pages
 - White Space for notations
 - Visual elements are embedded with text
 - Reduced redundancy
- Maintain cohesive layout and format
 - Land Use Analysis
 - Recreation
 - Community Facilities and Utilities
- Realistic goals and objectives





Executive Summary Layout

- Introduction
- Recommendations
 - Vision
 - Land Use
 - Economic Development
 - Transportation
 - Recreation
 - Conservation and Open Space
 - Natural and Historic Resources
 - Community Facilities and Utilities
 - Transportation Tables



Executive Summary Elements

LAND USE ANALYSIS RECOMENDATIONS

Housing Trends

Residential

STATUS Completed 2008

Year, Board

Ongoing:

Other:

- R1 Eliminate the existing "density bonus" allowances (Chapter 155-22.D1) in the Open Space Subdivision Regulations and consider incentives based on Landscaping, Building Materials, LEEDS Certification, and other environmentally progressive requirements.
- Adapt Traditional Nichhambard Dauchtmant and Transit Amintatad Dauchtmany DO **Completed Year:** This indicates the year a recommendation was completed W This recommendation has not been considered yet. (in blue) To Be Reviewed: This recommendation was not recommended, the year and who decided _{yn} Not Recommended: not to pursue (in red) The recommendation has been implemented and is not one with a completion date. - usually a policy or procedure change nd The recommendation is underway, and has a tentative completion date In Progress (Year): Other note or information regarding the recommendation



С

С

С

Sample Recommendations

Land Use

- G1- Review the dimensional regulations in zones, updating to promote more environmentally sensitive design ratios and promote proportional development.
 - Completed in 2009
- IN1 Update definitions for elderly care facilities.
 - Completed 2011
- AH4 Create a separate Housing Chapter of the Master Plan.
 - To Be Reviewed



Sample Recommendations

Transportation

- In addition to the funding sources described in this section, The City should consider impact fees when feasible and appropriate. As developers implement projects that have an identifiable impact on the surrounding transportation system, a fee should be exacted. This fee would be used towards offsetting impacts of the development in the form of roadway, intersection and related improvements.
 - Not recommended, 2010, Planning Board





Capital Improvements

674:5 - 9. Capital Improvements Program

- [Amended July, 2002 by NH Legislature]
- Allows any community with a Master Plan to prepare a six-year capital improvements program
- "The planning board... shall review the recommendations of the master plan in relation to the proposed capital improvements program."





Visioning

Vision Statement

A City with an emerging urban vibrancy guided by a small town sense of community.

 When Dover celebrates its 400th anniversary in 2023 it will be a dynamic community with an outstanding quality of life because it has achieved the following interconnected characteristics:





Vision Elements

- Safe family friendly neighborhoods, a strong sense of community and an excellent school system,
- The historic downtown is alive and vibrant,
- Government and schools are run effectively and efficiently with full transparency,
- Multiple transportation modes present,
- Traffic volumes/speeds are well managed,
- Dover attracts and retains stable, well-paying jobs,
- Rural character is preserved and infill development is encouraged,
- Enhanced environmental quality in all the City's activities.

vision



Chapters And Status

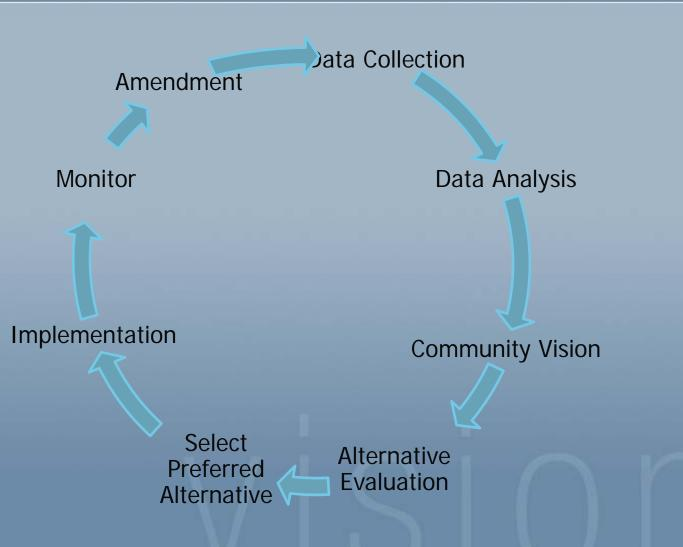
- Vision (2012)
- Natural Resources (2012)
- Economic Development (2011)
- Recreation (2009)
- Community Facilities (2009)
- Utilities (2009)
- Land Use (2007)
- Transportation (2000)

- Historic Resources (2000)
- Housing (1998)
- Implementation*
- Community Design
- Cultural Resources
- Energy
- Natural Hazards
- Neighborhood Plan
- Regional Concern
- * Included in each chapter



Next Steps

MP Years 1963, 1978, 1988, 1998, 2000, 2007, 2009, 2011, 2012, And?





Next Steps

DOVER DATA APPENDIX – 2013

A collection of demographic data covering US Census statistics, housing, employment, land use, economic indicators, energy, and transportation. Other chapters will reference this data and utilize the information to support recommendations.

STEWARDSHIP OF COMMUNITY RESOURCES CHAPTER - 2013

This chapter would include these topics:

- 1. Natural Resources
- 2. Natural Hazards
- 3. Cultural and Historic Resources
- 4. Energy





Next Steps

LAND USE CHAPTER - 2014

This chapter would include these topics:

- 1. Economic Development
- 2. Housing
- 3. Community Design

> TRANSPORTATION- 2015

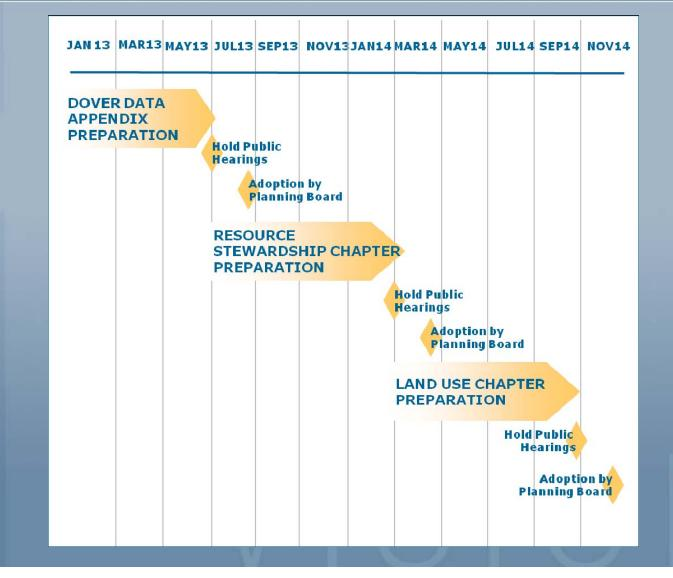
This chapter will guide how Dover invests in, maintains and properly manages a coordinated, safe, efficient and effective transportation system.





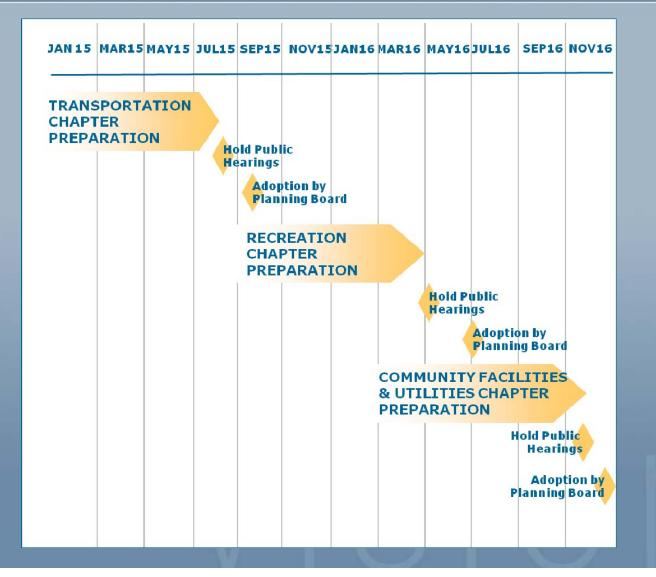
vision

Timeline 2013





Timeline 2015



vision



Questions

Christopher G. Parker, AICP, Director <u>c.parker@dover.nh.gov</u>

- Blog: <u>http://dovernhplanning.tumblr.com/</u>
- Facebook:

www.facebook.com/DoverNHPLanning

- Twitter: @DoverNHPlanning
- WWW: <u>www.dover.nh.gov/planzone.htm</u>