

CITY OF DOVER, NEW HAMPSHIRE MASTER PLAN

2022 Update on Recommendations

Executive Summary

Executive Summary

Department of Planning and Community Development
City of Dover, New Hampshire
288 Central Avenue; Dover, NH 03820
Phone 603.516.6008 • Fax 603.516.6049
http://www.dover.nh.gov/government/city-operations/planning/

Facebook: https://www.facebook.com/DoverNHPlanning
Twitter: @DoverNHPlanning

Table of Contents

INTRODUCTION	2
VISION	4
RECOMMENDATIONS	
LAND USE ANALYSIS	5
TRANSPORTATION	11
STEWARDSHIP OF RESOURCES	17
CLIMATE ADAPTATION	25
CONSERVATION AND OPEN SPACE	31
RECREATION	33
COMMUNITY FACILTIES AND UTILITIES	57

INTRODUCTION

Over the past decade, the City of Dover has undertaken a comprehensive recalibration of its Master Plan efforts. City staff reprioritized the Master Plan from a once in five to ten year project to an ongoing project. This recalibration ensures that the Master Plan is Dover's strategic plan impacting policy and development.

Evolution is part of the Master Plan process, in 2012 staff retained a consultant to develop a stand-alone Vision Chapter. This chapter lays out the framework for development of subsequent chapters, and is named "Dover 2023" to capture the look and feel Dover might have at 400 years old. Included in the chapter was extensive public participation opportunities, including citywide and neighborhood based public forums, as well as survey work and other traditional and nontraditional outreach.

In 2018 the Coastal Management/Climate Adaptation Chapter was adopted by the Planning Board. This chapter succeeded the 2017 Stewardship Chapter, 2017. In 2020 – 2022, staff is working with the Planning Board and consultants to update the Community Facilities/Utilities Chapter, and will work next on the Open Space and Conservation chapter.

Throughout the process, the City is fortunate to have dedicated citizens to serve on the Planning Board and volunteers to serve on the Master Plan Committees that assist in the preparation and review of each chapter. Below you will find a list of each of the members of the Master Plan Committees, with the chair's name in bold.

Visioning	Land Use	Transportation	Stewardship of
	Analysis		Resources
Robert Carrier	Gina Cruikshank	Matt Hanson	Robert Carrier
Dana Lynch	Robert Paolini	Dana Lynch	Elizabeth Goldman
Jack Mettee	Fergus Cullen	Jon Niehof	Cora Quisumbing-King
Jan Nedelka	Norm Fracassa	Moe Olivier	David Landry
Anne Ross	Marcia Gasses	Lee Skinner	Otis Perry
Kirt Schuman	Jerry Reese	Eric Swanson	Alison Webb
Alison Webb		Daniel Toland	Lindsey Williams
Climate Adaptation	Conservation &	Recreation ('19)	Community Facilities
	Open Space		and Utilities
Bill Baber	Thomas Fargo	Pat Campbell	Donald Andolina
Anna Boudreau	William Hunt	Robert Carrier	Bill Boulanger
Malone Cloitre	Anne Kotlus	Gina	William Colbath
Marcia Gasses	Barbara Lehocky	Cruikshank	Tom Humphrey
Haley Harmon	Lee Skinner	Linnea Nemeth	David Landry
Jan Nedelka	Dorothy Wagner	John O'Connor	Paul Vlaisch
John Peterman	Samuel Chouinard	Tim Paiva	
Cora Quisumbing-King			
Tom Thompson			

This document contains the goals, and adoption date for each chapter and reviews results to date. This is part of an annual review of the Dover's Strategic Planning process. The data contained herein is a snapshot of the progress made in creating the community Dover residents envision and is the work of many volunteers led by the City Council, Planning Board and other policy makers, with the support of the City Manager and staff.

Implementation Table Key

For newer chapters, there is an implementation table created. It contains the following information. As chapters are updated/rewritten, all will follow this format.

1 Action Type

There are four action types, including:

Outreach and Engagement

Studies and Initiatives

Operations, Policies, and Procedures

Regulatory

2 Action Item

3 Climate Topic

There are six climate topics, including:

WAQ: Water Availability and Quality

HS: Health and Safety

F: Food

E: Energy

I: Infrastructure

NR: Natural Resources

4 Interplay Among Other Climate Topics

Overlap between the six climate topics referenced above

S Priority

There are four priority rankings, including:

Ongoing: On-going: Actions which are continuous or already being carried out

Immediate: Actions which should be undertaken in 1–2 years

Short: Actions which should be undertaken in 3–5 years

Long: Actions which will take more than 5 years to initiate and complete

6 Responsible Party

The identified party or municipal department that is the acting or responsible body to implement that action item

7 Chapter Reference

The location within the chapter where additional information and details about that action item can be foun

-	mate Adaptation Chapter – Implementation S		Interpli				7	Carta.	\perp	S 1995	
Acto	n Items	Chinate Toric	WAQ	HS	F	E	I I	NR	Printy	Responsible Page	Chapter Reft mo
Outr	each and Engagement				_	_					
1	Encourage residents to implement water efficiency practices and conservation techniques by educating them on their water usage statistics, potential water supply issues, and the benefits of participating in water usage.	WAQ	x	x		x	x	x			Pgs. 12-1.
2	Encourage private well owners in vulnerable areas to test their water annually for salimity levels from saltwater intrusion and road salt	WAQ	x	x							Pg. 17
3	Support efforts to provide education on the health-related impacts associated with poor air quality to targeted populations living with chronic diseases	HS		x							Pg. 19
4	Develop an action plan to effectively communicate alerts and provide comprehensive measures that can be taken during emergency events aimed at vulnerable populations, as well as conduct outesach about local emergency preparedness and response plans and evacuation protocols	HS		x		x	x				Pgs. 17-2:
5	Provide information about vectors and vector-bome diseases to the public, offer tips on how residents can protect themselves with a focus on children in the school district	HS		x							Pgs. 20-2
6	Use widely visible public spaces, such as Henry Law Park, as opportunities to provide education on climate change impacts (e.g. sea-level rise)	HS	х	x				x			Pgs. 1-3
7	Partner with groups such as the NH Food Alliance and Seacoast Local to promote the distribution of fresh local food, provide agricultural awareness and education programs in school, and support and align with existing efforts	F	x		x			x			Pg. 24-26
8	Promote clean water activities to sustain and improve aquaculture opportunities such as shellfish and seaweed harvesting, and other fishenes.	F	x	x	x		x	x			Pgs. 26-2
9	Develop outreach materials that highlight the success and energy cost avoidance of the Johnson Control Inc. project, and encourage the City to participate in similar projects in other publically owned buildings.	E				x	x				Pgs. 30
10	Promote programs that provide opportunities for low-income and other vulnerable populations; groups to have a coses to affectable and senswable energy sources, as well as support the improvement of the City's alternative transportation and pedestrain options	E		x		x	x				Pg. 32-33
11	Provide education and outreach materials on distributed power generation opportunities at the municipal level to encourage the City to increase independence and residence against growing energy challenges	E				x	x				Pg. 34

The Status column uses	s the following terminology:
Completed Year:	Indicates the year completed
To Be Reviewed:	This recommendation has not
	been considered yet.
Not Recommended:	Recommendation was
Year, Board	not implemented, the year and
	who decided
Ongoing:	The recommendation has
	been implemented and is not
	one with a completion date
In Progress (Year):	The recommendation is
	underway, with tentative
	completion date

VISION

Adopted August 28, 2012

During the winter of 2012, the Community began anew the Master Plan work, which will culminate in a new cycle for Master Plan work in Dover. The document produced, the Visioning Chapter, was the culmination of more than five months of extensive public outreach efforts and public input at nine community and neighborhood meetings, twenty-four small group discussion sessions with more than one hundred and fifty people attending. The results of these efforts present a very compelling and expansive statement of what Dover residents would like the City to become in the year 2023, when the City is celebrating the 400th anniversary of its first settlement.

The Dover 2023 Vision includes three main components:

- 1. The Vision Statement:
 - Eight characteristics that describe what the community wants to possess in the year 2023
- 2. Vision Themes
 - Describing the Vision Statement in eight functional categories that are further detailed in:
- 3. Forty-nine vision Elements Explaining, in considerably more explicit terms, how the vision can be accomplished.

The Vision statement (Section 5) states:

hen Dover celebrates its 400th anniversary in 2023 it will be a dynamic community with an outstanding quality of life because it has achieved the following interconnected characteristics:

- Residents celebrate safe, family friendly neighborhoods, a strong sense of community and an excellent school system.
- The historic downtown is alive with a wide variety of retail, dining, entertainment, cultural opportunities and a mix of housing choices that make it the vibrant focal point of the community.
- Municipal government and schools are run effectively and efficiently with full transparency, resulting in high quality services, well maintained buildings and infrastructure, a great recreation system and a competitive property tax burden.
- The community is fully served by public transportation and is very accessible for walking, bicycling and persons with disabilities.
- Vehicular traffic volumes and speeds are well managed.
- Dover attracts and retains stable, well-paying employers because it is business friendly and has a high quality of life.
- Rural character is preserved and well designed development is encouraged in and around the downtown core and waterfront.
- Enhanced environmental quality and sustainability are actively pursued and inherent in all the City's activities.

LAND USE ANALYSIS RECOMMENDATIONS

Adopted February 24, 2015

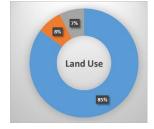
Themes and Vision:

Included in the 2012 Vision chapter was an implementation matrix suggesting how Vision elements should be reviewed by the community within the Land Use chapter of the Master Plan. This implementation matrix was used to frame the discussion of this chapter. To encourage neighborhoods to build a sense of community.

- Promoting and supporting the city's diversity of ages, incomes and origins.
- Keeping Dover an affordable place to live.
- Maintaining Dover's state of the art medical facilities and its status as a regional medical center.
- Facilitating a balanced supply of safe and attractive housing for individuals and families of all incomes.
- Downtown A vibrant and inviting family friendly, pet friendly, walkable focal point for the entire community.
- Preserve natural resources: water, watershed, air, farmland (aquifer conservation and filtration), and a working waterfront.
- High quality, low impact growth and development that preserves the city's more rural areas and focuses commercial activity in and around the urban core
- Mixed use development wherever appropriate.
- Planning and development regulations include architectural standards that preserve and safeguard the historic and architectural quality of Dover's historic buildings, downtown and neighborhoods.
- Underground utilities in new construction wherever it is feasible.
- Growing the leading edge and innovative economic base and continuing to provide more and better
 paying jobs including opportunities in the science, high tech and "green industry" fields.
- The development of new business parks consistent with the Dover 2023 vision.

Accomplishment Summary:

Acted Upon	In Progress	To Be Reviewed	Total
22	2	2	27
23	2	2	27



Recommendations and Implementation Plan -Land Use Analysis

Land Use

	Goal/Action	Priority	Responsibility	Chapter Reference	Status
Land Use Goal	Build a sustainable community that allows for modest growth industrial development compatible with Dover's historic urba				
Objective LU 1	Make Dover's downtown a vibrant and livable focal point for the c variety of retail, dining, entertainment, cultural opportunities and a	Vision Bullet #2, page 3			
LU 1.1	Redevelop the city-owned Cochecho waterfront parcel through a public-private partnership with a mix of uses that is consistent with the goals and elements of the 2005 Waterfront Charrette.	Short	Cochecho Waterfront Development Advisory Committee, DHA, City Council	Pages 24 & 29	In Progress (2022)
LU 1.2	Actively encourage development and redevelopment of the urban core through regulatory and non-regulatory means. Such development should provide opportunities for a mix of retail, office, service and residential uses.	Immediate and ongoing	Planning Department	Vision Action Bullet #5, page 4	Ongoing
LU 1.3	Forge public-private partnerships to redevelop vacant or underutilized city owned parcels	Immediate and ongoing	Planning Department	Vision Action Bullet #5, page 4	Ongoing
LU 1.4	Adopt regulations including architectural and landscape design standards to ensure quality, historically appropriate building design.	Short	Planning Board	Vision Action Bullet #9, page 5	Completed 2019
Objective LU 2	Enhance the quality of Dover's natural environment by ensuring loversiliency of its ecological and water resources, shorelines, open sparents.		on, conservation and	Vision Action Bullet #5, page 4	
LU 2.1	Explore various options (urban growth boundary, conservation easement acquisitions, density transfer credits, etc.) for preserving the remaining rural areas of the community.	Short	Planning Board, Conservation Commission	Vision Action Bullet #7, page 4	Ongoing
LU 2.2	Revise regulations to ensure that low impact storm water facilities, natural resource protection, and other ecological approaches to land use change are required through development review.	Short	Planning Board, Conservation Commission	Page 26	Completed 2016

Recommendations and Implementation Plan –Land Use Analysis

	Goal/Action	Priority	Responsibility	Chapter Reference	Status
LU 2.3	Revise regulations to add incentives to use certified high performance green buildings.	Short	Planning Board	Page 27	Completed 2019
LU 2.4	Review subdivision regulations and revise tools to guide land use change in rural areas to continue clustering of new development at higher densities.	Short and ongoing	Planning Board, Conservation Commission	Vision Action Bullet #7, page 4	Completed 2018
LU 2.5	Create a provision in the subdivision regulations that requires a minimum of a pedestrian connection between developments to improve transportation options and reduce vehicle trips.	Short and ongoing	Planning Board	Page 25	Completed 2020
LU 2.6	Continue the identification and purchase of conservation easements and fee title on properties with critical natural resources.	Ongoing	Conservation Commission and Open Lands Committee	Pages 27 & 29	Ongoing
LU 2.7	Review the recommendations related to climate change adaptation from the New England Climate Adaptation Project reports and any subsequent efforts and incorporate, where appropriate, action items.	Ongoing and short	Planning Board, City Council, Community Services	Page 27	Ongoing
Objective LU 3					
LU 3.1	Implement the recommendations from the Downtown Pedestrian and Vehicular Access and Streetscape Study for transportation infrastructure and streetscape improvements in the downtown	Short, intermediate, and long	City Council	Page 7	In Progress (2025)
LU 3.2	Implement the new complete streets/green streets policy in the Dover to encourage multi-modal designs and low impact development stormwater solutions.	Short and intermediate	Planning Department and Community Services	Pages 25 & 26	Completed 2018

Recommendations and Implementation Plan -Land Use Analysis

Economic Development

	Goal/Action	Priority	Responsibility	Chapter Reference	Status
Economic Development Goal	Dover attracts and retains stable, well-paying employers becahigh quality of life.				
Objective ED 1	Grow an innovative economic base that attracts and retains stable quality of life.	Vision Bullet #6, page 3			
ED 1.1	Continue to work closely with existing and potential new employers who will provide stable, quality jobs to Dover area residents.	Ongoing	DBIDA	Vision Action Bullet #11, page 5	Ongoing
ED 1.2	Investigate ways to grow the City's economic base utilizing existing and new office/industrial spaces that are appropriately located and consistent with the master plan vision for Dover.	Ongoing	DBIDA	Vision Action Bullet #12, page 5	Ongoing
ED 1.3	Investigate redevelopment options for the existing industrial park areas. This would include the Pre-1990s parks Crosby Road, Industrial Park Drive, Sumner Drive, and Progress Drive.	Intermediate	DBIDA	Pages 23, 24, & 29	Completed 2019
ED 1.4	Identify sites and construct new business/industrial parks as market demand dictates.	Ongoing	DBIDA	Vision Action Bullet #12, page 5	Completed 2019

Recommendations and Implementation Plan -Land Use Analysis

Housing

	Goal/Action	Priority	Responsibility	Chapter Reference	Status
Housing Goal	Provide opportunities for a balanced supply of safe, affordabl individuals and families of all ages and incomes.				
H 1.1	Work with the Dover Housing Authority and others to track housing inventory to be sure there are enough units to continue to meet Dover's housing needs.	Ongoing	Dover Housing Authority and Planning Department	Vision Action Bullet #2, page 4	Completed 2019
H 1.2	Establish partnerships with developers to provide creative regional solutions which promote a diversity of housing development that keeps pace with changes in population and job growth.	Short	Planning Department	Vision Action Bullet #2, page 4	Ongoing
H 1.3	Develop educational material for advocacy about regional housing issues.	Short	Planning Department	Vision Action Bullet #2, page 4	Completed 2019
H 1.4	Encourage in-fill development and adaptive re-use projects that incorporate a residential component.	Ongoing	Planning Board and DBIDA	Pages 19, 20 & 29	Ongoing
H 1.5	Consider density bonuses for small homes (below 1,000 square feet) and other innovative tools.	Short	Planning Board	Pages 19 & 20	Completed 2018, 2020

Recommendations and Implementation Plan –Land Use Analysis

Energy

	Goal/Action		Goal/Action Priority Responsibility		Chapter Reference	Status
Energy Goal						
EN 1.1	Consider providing incentives for developments that propose energy conservation measures.	Short	Planning Department	Page 25	Completed (2020)	
EN 1.2	Promote sustainable development through the city's use of recycled materials, Energy Star rated products, and sustainable building materials.	Short	City Purchasing	Page 25	To Be Reviewed	
EN 1.3	Encourage the use of local suppliers to minimize fuel costs and pollution and promote local job creation.	Intermediate	City Purchasing	Page 25	To Be Reviewed	
EN 1.4	Encourage federal, state and regional efforts to increase infrastructure capacity for energy supply, including pipelines for natural gas.	Intermediate	City Council	Page 25	Ongoing	
EN 1.5	Develop an alternative energy ordinance to encourage use of alternate sources of energy, such as solar power.	Intermediate	Energy Commission and Planning Department	Page 25	Completed (2020)	

TRANSPORTATION RECOMMENDATIONS

Adopted August 23, 2016

Themes and Vision:

The Vision Chapter presents a transportation theme that states: Dover has an excellent and fully interconnected transportation system for pedestrians, bicyclists, motor vehicles and a public transportation system that is supportive of, and responsive to, new technology and continuous improvement.

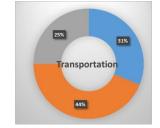
This theme is further articulated and defined by the transportation elements presented below. These elements were ranked by priority through the visioning process, with the first being the most important. They are:

- 1. A walkable community complemented by citywide pedestrian, bicycle, and wheelchair-accessible features
- 2. A public transit system that services the entire community
- 3. Traffic-calming measures to manage speed and "pass through" traffic in the downtown and neighborhoods
- 4. Physical and directional signage improvements designed to facilitate legal, safe traffic flow for vehicles and pedestrians throughout the City

The Transportation Chapter of the Master Plan is intended to identify the transportation actions needed for the next 10 years to realize the City's transportation vision. Therefore, the transportation theme and elements are the foundation from which the Transportation Chapter recommendations were derived.

Accomplishment Summary:

Acted Upon	In Progress	To Be Reviewed	Total
10	14	8	32



Connectivity (C)

	Goal/Action	Priority	Responsibility	Chapter Reference	Status
Goal	Dover provides an attractive, integrated transportation network pedestrian, bicycle, and public transit travel throughout the C	and promotes			
Objective C 1	Build and maintain attractive infrastructure that accommodate neighborhoods.				
Action C 1.1	Conduct a citywide existing conditions sidewalk inventory and establish a sidewalk asset management plan that will be used to set annual sidewalk budgets and set priorities for implementation into the CIP.	Immediate	Transportation Advisory Commission	Pg. 18-22	In Progress (2022)
Action C 1.2	Use the sidewalk asset management plan to target the construction of sidewalk that connects people to land use (such as connecting the Dover Transportation Center to the downtown or connecting neighborhoods to the Community Trail and other recreational facilities).	Long	Planning and Community Services	Pg. 20	In Progress (2022)
Action C 1.3	Construct sidewalks to connect densely populated areas to the existing sidewalk network and public transit service.	Short	Community Services	Pg. 21-22	In Progress (2022)
Action C 1.4	Utilize existing easements (if allowed) and/or open space parcels to build new off-road pedestrian and bicycle paths between existing neighborhoods.	Ongoing	Community Services	Pg. 23-24	To be Reviewed
Action C 1.5	Continue to be persistent in pursuing funds from sources such as Federal Transportation Alternative Program (TAP) and Congestion Mitigation and Air Quality (CMAQ) improvement programs. Successful funding of these types of projects will continue to allow Dover to keep the mix of transportation improvements balanced, with due attention given to the lesser utilized modes of transportation such as bicycle and pedestrian. The City should prioritize its applications through the local TIP process and develop no more than three solid, well-supported applications in each funding cycle. It should also be prepared to advocate and present on behalf of those applications before the State selection	Ongoing	Planning	Pg. 4	Ongoing

	Goal/Action	Priority	Responsibility	Chapter Reference	Status
Action C 1.6	The City, through its Commissioners and staff, should remain actively engaged in the Strafford Regional Planning Commission and should clearly and actively advocate for the interests of Dover and the Seacoast region of the state.	Ongoing	Planning Board and Planning	Pg. 4	Ongoing
Objective C 2	Expand transit service and improve transportation facilities to	attract more	users.		
Action C 2.1	Investigate the potential to expand COAST transit service to cover the densely populated neighborhood of Spruce Lane/Garrison Road/Back River Road and construct other supporting elements.	Long	Planning	Pg. 25	Completed 2019
Action C 2.2	Install new, comfortable bus shelters to encourage more ridership.	Short	Planning and Community Services	Pg. 25-29	Completed 2019
Action C 2.3	Construct sidewalk (or alternative, such as a widened shoulder) on primary roadways within the 10-minute walk distance of bus service that currently have no pedestrian accommodations.	Long	Community Services	Pg. 17-18	To be Reviewed
Action C 2.4	Consider supply strategies such as preferential parking for carpools. Measures such as these have no infrastructure cost associated yet can have a positive impact on the availability of parking through the more efficient use of existing supply. Areas for investigation should include Spaulding Turnpike Exits 7 and 8, and at the Dover Ice Arena.	To Be Reviewed	Transportation Advisory Commission	Page 5	To be Reviewed
Objective C 3	Provide a bicycle network that is integrated into the City's tra	nsportation sy	stem.		
Action C 3.1	Prepare a citywide bike plan that identifies existing gaps, determines recommended routes with specific treatments and amenities, and establishes an implementation strategy, including the location and supply of bike racks.	Immediate	Planning	Pg. 23	In Progress (2022)
Action C 3.2	Seek opportunities to connect bicycle routes to the community trail.	Short	Planning	Pg. 23	In Progress (2022)
Action C 3.3	Evaluate and implement bike routes via formal lanes or sharrows on the more heavily used City streets.	Short	Transportation Advisory Commission	Pg. 23	In Progress (2022)
Action C 3.4	Evaluate and implement recreational bike loops via sharrows.	Short	Transportation Advisory Commission	Pg. 23	In Progress (2022)

Traffic Calming (TC)

	Goal/Action	Priority	Responsibility	Chapter Reference	Status
Goal	Dover's streets are well-directed and well-managed in an envi enhances the most desirable characteristics of the downtown neighborhoods.				
Objective TC 1	Transform mobility through the City via Complete Streets and inviting and vibrant community for all modes of travel.	forts to create an			
Action TC 1.1	Implement the Preferred Alternative of the 2015 Downtown Dover Pedestrian and Vehicular Access and Streetscape Plan.	Short	Planning	Pg. 4,30	In Progress (2025)
Action TC 1.2	Adopt regulations that create access management overlay districts for the four corridors identified.	Short	Planning Board	Pg. 30	In Progress (2023)
Action TC 1.3	Complete traffic calming studies and implement recommendations for the eight corridors identified.	Ongoing	Planning and Community Services	Pg. 31	In Progress (2022)
Action TC 1.4	Program and fund streetscape/reconstruction projects identified.	Short	Planning Board and City Council	Pg. 31-32	Ongoing
Action TC 1.5	Establish a wayfinding and signage program for the downtown that can implemented in phases.	Short	Planning	Pg. 34	Completed 2021
Action TC 1.6	Design a new street network on the riverfront property that is in scale with the historical street design if the city, focused on livable streetscapes and constructed with a first class sidewalk system.	Short	Planning	Pg. 5	Completed 2021
Action TC 1.7	Provide full accommodation in the design for the planned Dover Downtown trolley system including pullouts and integral bus shelter center.	Intermediate	Planning and Community Services	Pg. 5	To be Reviewed
Action TC 1.8	Implement improvements to Henry Law Avenue, including full sidewalks and reconstruction of the street to accommodate all users in a speed-controlled setting using cost-effective, appropriate traffic calming techniques.	Long	Community Services	Pg. 5	In Progress (2023)

	Goal/Action	Priority	Responsibility	Chapter Reference	Status
Action TC 1.9	City should pursue an easement from Hannaford's to eliminate Merry Street.	Intermediate	Planning and Community Services	Pg. 5	In Progress (2022)
Objective TC 2	City streets are posted with speed limits that are appropriate a the existing environment.	and consistent w	vith the character of		
Action TC 2.1	Adopt a formal policy for posting speed limits on City streets by 2018.	Intermediate	Transportation Advisory Commission and City Council	Pg. 31, 33	In Progress (2022)
Objective TC 3	The City capitalizes on opportunities to implement connective through on-going annual City projects and maintenance.	ity and traffic ca	alming measures		
Action TC 3.1	Implement a policy that evaluates the possibility of restriping City Streets during the routine paving/maintenance to incorporate bike lanes or sharrows before the work is performed.	Immediate	Community Services	Pg. 33-34	Ongoing
Action TC 3.2	Implement a policy that considers the application of widened shoulders in lieu of formal sidewalks where safe and applicable.	Immediate	Community Services	Pg. 22-23	Ongoing

Technology (T)

	Goal/Action	Priority	Responsibility	Chapter Reference	Status
Goal	Dover's transportation system utilizes advanced technology to multimodal mobility throughout the City and provides users we data to enhance convenience.				
Objective T 1	Dover is actively and continually building the components of				
Action T 1.1	Establish a Transportation Technology Committee to explore and evaluate technology components that will advance Dover's transportation system, and develop a multimodal intelligent transportation infrastructure plan (MITIP).	Intermediate	Planning	Pg. 35	To be Reviewed
Action T 1.2	Prioritize and implement action items that result from the MITIP.	Intermediate	Planning	Pg. 35	To be Reviewed
Action T 1.3	Continue to work with State government in adopting regulations that allow the use of bus prioritization in urban areas.	Ongoing	Planning	Pg. 35	Completed 2017
Action T 1.4	Work with COAST to implement technology such as NextBus to provide real time data of bus arrivals for riders.	Short	Planning	Pg. 30, 35	Completed 2019
Objective T 2	Dover is ready and prepared to be responsive in the event of u incidents.	inanticipated m	ajor traffic		
Action T 2.1	Develop incident management plans that are ready for immediate implementation as needed to address unanticipated traffic events in the City.	Long	Police Department	Pg. 36	To be Reviewed
Action T 2.2	Establish an annual meeting where those responsible for the implementation and execution of plans (emergency responders and other City officials) review its components and update it accordingly.	Long	Fire Department	Pg. 36-37	To be Reviewed

STEWARDSHIP OF RESOURCES RECOMMENDATIONS

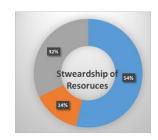
Adopted February 14, 2017

Themes and Vision:

Dover's creation of this Chapter of the Master Plan is intended to illustrate how the network of resources within the community are interconnected. Traditionally, these resources and the issues related to them have been inventoried and presented in individual chapters. By integrating them in one chapter, a systems approach is taken to better understand the many ways our resources affect each other, identify potential stewardship actions that have implications for several resources, and recommend cost-effective initiatives that will preserve Dover's unique character. This integrated approach also presents an opportunity to explore how these diverse resources and related issues contribute to the Vision of Dover as a dynamic community with an outstanding quality of life.

Accomplishment Summary:

Acted Upon	In Progress	To Be Reviewed	Total
30	8	18	56



Outreach and Education

		Interplay among Topics									
	Action	NR	НС	NH	СМ	Ε	SC			Chapter Referenc e	Status
1	Develop an information sharing program focused on the importance of Dover's shared resources.	X	X	X	X	X	X	Н	Planning	7	To be Reviewed
2	Create opportunities for identifying and voluntarily protecting viewsheds and scenic road segments.	X	X					M	Conservation Commission & Open Lands Committee	23	To be Reviewed
3	Incentivize the conversion of impervious surfaces and implementation of low impact development stormwater management strategies through property owner action.	X	X	X	X	X	X	М	Planning Board	15	Ongoing
4	Develop metrics for healthy ecosystem services. Set specific quality goals for water, air, soil, carbon sequestration, and other natural resources and support voluntary resident and business	X		X	X	X	X	L	Planning Board	16	To be Reviewed
5	Provide education opportunities and assistance for property owners interested in placing their properties on the National Register of Historic Places or who want to protect and enhance their historic properties.		X				X	М	Heritage Commission	15	To be Reviewed
6	Provide education, outreach, and incentives to encourage developers and homeowners to pursue energy conservation measures on their properties.	X				X		Н	Energy Commission	15, 34	Ongoing

7	Review opportunities for an outreach and education campaign to increase awareness of how to protect against losses during severe weather events.	X		X	X		X	M	Fire Department & Media Services	15	To be Reviewed
8	Explore opportunities for citizen feedback for some public meetings, particularly ones that are televised, using an online platform or other technology.						X	Н	City Council & Media Services	28, 29	To be Reviewed
9	Create a communication platform that identifies existing and new initiatives that build social capital.						X	M	City Council	28, 29	To be Reviewed
10	Develop and support opportunities for K-12 and secondary education students to engage in Dover oriented projects.	X	X				X	M	Planning & SAU	28,29	Ongoing
	Studies and Initiatives										
11	Investigate Class B dams with NH Water Resources Board and produce an assessment and report identifying policy actions needed.	X	X	X	X	X	X	M	Conservation Commission	31,34	To be Reviewed
12	Create a Strategic Conservation Plan for Dover that uses multiple objectives such as natural resource protection, hazard mitigation, historic and cultural resources, social capital potential, sustainability and resilience.	X	X	X	X	X	X	Н	Conservation Commission	15, 16	To be Reviewed
13	Implement the use of tools that improve analysis and reporting of data gathered from energy audits and assessments for all municipal buildings, operations, and vehicles.	X				X	X	М	Energy Commission	32	Completed 2020
14	Identify and adopt a carbon limit and specific reduction strategies for City buildings and vehicles. Encourage similar actions by residents and businesses.	X				X	X	M	City Council & Energy Commission	28, 34, 35	In Progress (2022)

15	Support creation of a regional task force for exploring and making recommendations for harnessing tidal power for low carbon electrical generation.	X		X		X		L	City Council	34	Completed 2020
16	Create opportunities that promote best use of prime agricultural land.	X		X		X	X	Н	Conservation Commission	15	To be Reviewed
17	Support the continued collection and presentation of Dover's pre and post settlement history and culture through varied platforms such as memorials, walking tours and digital mediums.		X					M	Heritage Commission	18, 24	Ongoing
	Support programs such as Scenic Byways or American Heritage Rivers.	X	X	X	X			M	City Council & Planning Board	24	To be Reviewed
19	Promote opportunities for public, public/private and intergovernmental renewable energy generation.	X	X	X		X		M	Energy Commission	34	In Progress (2022)
	Strengthen regulations to protect wetlands in critical areas to buffer Dover from flooding, improve water quality, and support biodiversity.	X	X	X				M	Planning Board	36	In Progress (2022)
21	Create and adopt a climate resilience Master Plan chapter.	X	X	X	X	X	X	Н	Planning Board	40, 41	Completed 2018
22	Support activities that reduce inland flood risks and potential infrastructure damage across the City.	X		X	X			M	City Council & Planning Board	40, 41	Completed 2021
23	Support continued water quality monitoring for all fresh and saltwater bodies.	X		X	X			Н	City Council	43	Ongoing

24	Support neighborhood improvement initiatives and incentives that promote social capital and community resilience.	X				X	X	М	City Council & Planning Board	28	Ongoing
25	Complete the Berry Brook Project and use as a model for similar projects throughout the City.	X		X				Н	City Council	36	In Progress (2022)
26	Support efforts to assess the health and well-being of the citizens of Dover to assure continued provision of appropriate support services.						X	M	City Council	29	To be Reviewed
27	Encourage arts engagement and increased social capital through promotion of public art in both public and private spaces and through the creation of creative spaces such as makerspaces, community studio/education spaces, affordable artist housing, co-working spaces, shared kitchen spaces.		X				X	Н	Arts Commission	35	Completed 2020
28	Support the development of a social capital working group that provides technical guidance to community based efforts and initiatives.						X	M	City Council	29	To be Reviewed
Reg	gulatory Changes										
29	Enhance existing stormwater management requirements to also create habitat and potential food production, reduce the heat island effect, improve air quality, meet recreational needs, supports opportunities for education, etc.	X		X	X	X		M	Planning Board	15, 36	To be Reviewed
30	Develop regulations for an environmental and wildlife impact analysis for large development.	X		X	X			Н	Planning Board	15	In Progress (2022)
31	Create development guidelines for the gateways into the City to protect their historic character and ensure that new development is consistent with this character.		X			X	X	Н	Planning Board	23, 24	Completed 2020

32	Review, and update where necessary, regulations to ensure environmental quality and historically appropriate building design.	X	X	X		X		M	Board & Conservation Commission	16	Completed 2019
33	Use nationally recognized codes and standards such as ICC and NFPA codes, explore the adoption of regulations and policies that achieve improved energy efficiency for buildings and developments.		X			X		Н	Building Official	34	Completed 2019
34	Explore the creation of an ordinance to encourage use of renewable sources of energy.	X		X		X		M	Planning Board	34	Completed 2020
35	Identify opportunities to reduce regulatory and financial barriers to the implementation of renewable and alternative energy sources in all sectors of the community.	X				X		M	City Council & Planning Board	34	Completed 2020
36	Review and consider policies that promote the use of passive energy building practices and active solar orientation in new or renovated buildings.	X				X		M	Planning Board & Building Official	35	Completed 2020
37	Explore regulations that establish special assessment districts that allow commercial building owners to finance cash-positive energy-efficiency and renewable-energy projects.	X				X	X	M	City Council	34	To be Reviewed
38	Explore the promotion of renewable energy system tax incentives.	X				X		M	City Council	34	Completed 2019
39	Explore the creation of regulatory language that guides the integration of landscaping, stormwater management, and other site elements in the site plan and subdivision regulations.	X		X				Н	Planning Board	15, 41	Completed 2018
40	Review existing land use regulations, and develop as appropriate, methods to reduce heat-island effects.	X		X	X	X		L	Planning Board	15, 41	Completed 2018

41	Investigate the creation of a Stormwater Utility to fund the retrofitting of existing properties with low-impact development strategies that will address stormwater and flooding related issues.	X		X	X			Н	City Council	15	Completed 2022
42	Review existing regulatory requirements and practices to determine if required riparian buffers are providing adequate protection from runoff and are maintaining sufficient natural cover adjacent to surface waters and wetlands, flood storage areas, and groundwater resources.	X		X	X			М	Conservation Commission	15, 36	Completed 2022
43	Create development standards that require the inclusion of opportunities for social or civic engagement within new development.		X				X	Н	Planning Board	28, 29	Completed 2019
44	Create development review standards that address energy conservation.	X	X			X		Н	City Council, Planning Board & Building Official	35	To be Reviewed
Cit	y Operations, Policies and Procedures										
45	Maintain an accurate inventory of City trees and develop an "urban tree plan" that provides tree planting and removal guidelines.	X	X	X		X	X	М	Planning	15, 16	Completed 2019
46	Create more extensions of the community trail into natural environments.	X				X	X		Recreational Advisory Board	29	In Progress (2022)
	Promote sustainable municipal operations and development practices through the implementation of strategies that support energy efficiency and the use of recycled or sustainable materials and products.	X				Х	X	Н	City Council	33, 34	Completed 2018

48	Update the vehicle replacement program to include strategies for a city vehicle fleet powered by alternative energy sources and considers public/private partnerships for develop of fueling/support facilities.	X		X		X		M	City Council	33, 34	In Progress (2022)
49	Investigate the use of off-grid or hybrid renewable energy systems for safety service agencies and emergency shelter locations.	X		X	X		X	M	City Council	33, 34	To be Reviewed
50	Increase the dedicated funding source for land conservation and resilience-related projects.	X		X	X	X		M	City Council	15	Completed 2018
	Review the City's culvert sizing and clearing policies to assure that they account for anticipated climate change related impacts.	X		X	СМ			L	Community Services	37, 39	To be Reviewed
52	Explore the use of CDBG funding to address Federal and State climate resilience objectives.	X	X	X					City Council & Planning	40, 41	Completed 2019
53	Incorporate sea level rise predictions and other climate change related impacts when planning infrastructure investments in Dover's Capital Improvement Program.	X	X	X	X			Н	City Council	39, 40, 41	Completed 2017
	Continue efforts to identify new drinking water sources and to protect both existing and potential sources.	X		X	X			Н	City Council	15, 44, 45	Ongoing
55	Revisit Dover's non-metered water usage by residents/businesses and the possibility of creating a fee associated with this water usage that could be placed in a capital reserve for addressing stormwater management concerns.	X			X				Utilities Commission	15	In Progress (2022)
56	Investigate participation in the Community Rating System (CRS).	X		X	X			M	City Council	36, 39, 40	Completed 2021

CLIMATE ADAPTATION RECOMENDATIONS

Adopted February 27, 2018

Themes and Vision:

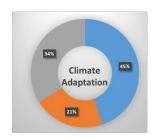
Dover has proactively understood that it has been and will continue to be confronted with a variety of coastal hazards associated with climate change, including flooding from storm surges and extreme precipitation. As an inland coastal community, the City is particularly susceptible to flooding in low-lying areas along the Bellamy River, the Piscataqua River, at the confluence of the Cochecho River and the Salmon Falls River, and along the shores of Little Bay.

This chapter examines climate change in a holistic way and offers progressive recommendations that inform future land use decisions in order to limit public and private risk and vulnerability. The specific areas reviewed and discussed include:

- Water availability and quality
- Health and safety
- Food
- Energy
- Infrastructure
- Natural Resources

Accomplishment Summary:

Acted Upon	In Progress	To Be Reviewed	Total
21	10	16	47



Α	т.	Climate	Interplay	Amon	ng Oth	ner Cli	mate '	Topics	D	Responsible	Chapter	C
Actio	n Items	Topic	WAQ	HS	F	Е	Ι	NR	Priority	Party	Reference	Status
Outro	each and Engagement											
1	Encourage residents to implement water efficiency practices and conservation techniques by educating them on their water usage statistics, potential water supply issues, and the benefits of participating in water audits	WAQ	X	X		X	X	X	О	Utilities Commission	Pgs. 12-13	In Progress (2022)
2	Encourage private well owners in vulnerable areas to test their water annually for salinity levels from saltwater intrusion and road salt	WAQ	X	X					S	Community Services Department	Pg. 17	To Be Reviewed
3	Support efforts to provide education on the health-related impacts associated with poor air quality to targeted populations living with chronic diseases	HS		X					L	Health Committee	Pg. 19	To Be Reviewed
4	Develop an action plan to effectively communicate alerts and provide comprehensive measures that can be taken during emergency events aimed at vulnerable populations, as well as conduct outreach about local emergency preparedness and response plans and evacuation protocols	HS		X		X	X		S	Fire and Rescue	Pgs. 17-22	To Be Reviewed
5	Provide information about vectors and vector-borne diseases to the public, offer tips on how residents can protect themselves with a focus on children in the school district	HS		X					L	Health Officer	Pgs. 20-21	Completed 2020
6	Use widely visible public spaces, such as Henry Law Park, as opportunities to provide education on climate change impacts (e.g. sea-level rise)	HS	X	X				X	I	Planning	Pgs. 1-3	Completed 2019
7	Partner with groups such as the NH Food Alliance and Seacoast Local to promote the distribution of fresh local food, provide agricultural awareness and education programs in schools, and support and align with existing efforts	F	X		X			X	S	Energy Commission	Pg. 24-26	To Be Reviewed
8	Promote clean water activities to sustain and improve aquaculture opportunities such as shellfish and seaweed harvesting, and other fisheries	F	X	X	X		X	X	S	Planning Department	Pgs. 26-27	In Progress (2022)
9	Develop outreach materials that highlight the success and energy cost avoidance of the Johnson Control Inc. project, and encourage the City to participate in similar projects in other publically owned buildings	Е				X	X		I	Energy Commission	Pgs. 30	Completed 2022
10	Promote programs that provide opportunities for low-income and other vulnerable populations/groups to have access to affordable and renewable energy sources, as well as support the improvement of the City's alternative transportation and pedestrian options	E		X		X	X		S	Utilities Commission	Pg. 32-33	To Be Reviewed
11	Provide education and outreach materials on distributed power generation opportunities at the municipal level to encourage the City to increase independence and resilience against growing energy challenges	E				X	X		S	Energy Commission	Pg. 34	In Progress (2022)

Λ:	v. Th	Climate	Interplay	Amor	ng Oth	ner Cli	mate '	Горісѕ	D.::	Responsible	Chapter	Chataa
Actio	n Items	Topic	WAQ	HS	F	Е	I	NR	Priority	Party	Reference	Status
12	Provide education and outreach materials on flood management options to homeowners and private businesses that have been identified as located in vulnerable areas	I		X			X		I	Zoning Admin	Pgs. 34-36	Ongoing
13	Provide information to residents on the potential adverse impacts of pesticide use on native habitats	NR		X	X			X	L	Community Services Department	Pgs. 47-49	Ongoing
14	Promote the yearly king tide photo event to raise awareness on rising sea levels in local vulnerable areas, and encourage municipal staff and residents to participate	I		X			X	X	I	Planning Department and Media Services	Pgs. 34-35	Ongoing
Studio	es and Initiatives											
15	Research ongoing efforts and investments in water-saving technology, and promote the widespread use of rain gardens and rain barrels	WAQ	X		X	X	X	X	I	Utilities Commission	Pgs. 12-13	In Progress (2022)
16	Identify opportunities to increase groundwater recharge levels around existing aquifers and wellhead protection areas	WAQ	X					X	I	Conservation Commission	Pg. 12-13	Ongoing
17	Identify potential vulnerable areas to extend municipal water infrastructure	WAQ	X				X		S	Planning Department	Pg. 17	In Progress (2022)
18	Explore feasibility and benefits of water efficiency rebate programs for residential and business customers	WAQ	X			X			S	Planning Department	Pgs. 12-13	To Be Reviewed
19	Ensure land use regulations encourage the use of green roofs or rooftop gardens	HS	X	X	X	X	X	X	L	Planning Department	Pgs. 17-19	Completed 2019
20	Support effective and cost efficient ways to manage vector populations with natural controls	HS		X				X	L	Fire Department	Pgs. 20-21	To Be Reviewed
21	Support the existing farmers' market, as well as identify a series of potential locations for future community gardens that offer ease-of-use and accessibility	F			X				I	Economic Developmen t Department	Pg. 22-24	Completed 2019
22	Investigate the feasibility of implementing a food composting pilot program at Public Works to determine public interest in food waste composting and obtain insight into operational adjustments when collecting food waste, as well as partner with existing residential compost programs to offer curbside pick up	F			X		X	X	L	Planning and Community Services Departments	Pgs. 22-23	Completed 2021

Δ	Τ.	Climate	Interplay	Amon	ıg Oth	ner Cli	mate '	Topics	D : :	Responsible	Chapter	C
Actio	n Items	Topic	WAQ	HS	F	Е	I	NR	Priority	Party	Reference	Status
23	Explore the feasibility of installing solar panels on multiple City-owned building, the adaptive reuse of existing brownfields/Superfund sites for solar arrays	Е				X	X		О	Energy Commission	Pg. 33	In Progress (2022)
24	Use both the C-RiSe and New England Climate Adaptation Project reports as guides to conduct assessments on vulnerable infrastructure due to climate change	I	X	X			X	X	S	Planning and Community Services Departments	Pgs. 36-41 & 51-52	In Progress (2022)
25	Explore funding opportunities to run a groundwater flow model of groundwater rise, and develop a series of mitigation actions	I	X	X			X	X	I	Planning Department	Pgs. 17 & 37-38	To Be Reviewed
26	Work with the Dover Housing Authority, as well as private developers, to ensure they are considering climate change related impacts into their long-term planning initiatives	I		X			X		L	Planning Department	Pgs. 34-36	Ongoing
27	Coordinate with utility companies to evaluate distributed energy sources and to conduct a vulnerability analysis on electrical utilities that have been identified in the C-RiSe report to develop recommendations for potential upgrades	I		X		X	X		L	Community Services Department	Pg. 31 & 41	To Be Reviewed
28	Conduct an annual risk assessment to monitor dry conditions and landscape changes to determine if the threat of significant wildland fire has been raised, and if so – develop a wildland response plan accordingly	NR	X	X			X	X	L	Fire Department	Pgs. 31 & 43-47	To Be Reviewed
29	Consider the importance of natural systems when making decisions on infrastructure projects that propose a hardened shoreline and encourage options that protect existing salt marsh habitat and allow for future migration with potential sea-level rise	NR	X				X	X	L	Planning and Community Services Departments	Pgs. 51-52	To Be Reviewed
Oper	ations, Policies, and Procedures											
30	Consider installing or upgrading renewable cooling resources and technologies when significant improvements are made to public or municipally-owned buildings	HS		X		X	X		S	Fire Department	Pgs. 17-19	To Be Reviewed
31	Incorporate additional trees and native vegetation, while also preserving mature trees, into the downtown landscape and other City-owned properties in order to help lower surface and air temperatures by providing shade	HS	X	X		X		X	Ī	Planning and Community Services Departments	Pgs. 17-19	Completed 2021
32	As new industry guidance on vector borne diseases emerges from EMS and the CDC, ensure that emergency responders update their training as part of the required two-year continuing education cycle	HS		X					S	Police and Fire Departments	Pgs. 20-21	Completed 2020

Λ	T.	Climate	Interplay	Amon	ıg Oth	ner Cli	mate '	Горісѕ	Priority	Responsible	Chapter	C
Actic	n Items	Topic	WAQ	HS	F	Е	Ι	NR	Priority	Party	Reference	Status
33	Incorporate the most up-to-date sea-level rise and storm surge maps, extreme precipitation data, and hurricane models into the City's Local Emergency Operations and Hazard Mitigation plans	HS		X					L	Fire Department	Pgs. 21-22	Completed 2018
34	Evaluate existing regulations to identify any road blocks to local, small scale agriculture and fisheries distribution through direct-to-consumer market operations	F			X			X	S	Planning Department	Pgs. 22-24	To Be Reviewed
35	Provide financial information to the public on the importance of incorporating the total cost of ownership into municipal purchase agreements in regard to energy costs in order to determine the overall lifecycle cost of new energy products or services	Е				X			S	Energy Commission	Pgs. 32-33	To Be Reviewed
36	Work with the Fire Department, NH Homeland Security and Emergency Management, and Eversource to gain a better understanding of how wildfires, hurricanes, flooding, and severe winter weather can damage transmission poles and other electricity infrastructure	Е		X		X	X		S	Fire Department	Pg. 31 & 41	To Be Reviewed
37	Reference the Science and Technical Advisory Panel's (STAP) report when siting and designing long-term public infrastructure projects and CIP projects that may be at risk to climate change impacts	I		X			X		I	Planning Department	Pgs. 8-9	Ongoing
38	Develop a more consistent and reliable source of land conservation funding to be set aside on an annual basis to support easement acquisitions and transaction costs, as well as cost of annual easement monitoring obligations	NR	X					X	I	Conservation Commission, Open Lands Committee and City Council	Pgs. 49-50	Completed 2018
39	Incorporate new scoring criteria into existing land conservation prioritization efforts that consider climate adaptation benefits when evaluating land for conservation purposes	NR	X				X	X	I	Conservation Commission and Open Lands Committee	Pgs. 49-50	Completed 2019
40	Control invasive (plant/insect) species by implementing management strategies	NR		X	X			X	S	Conservation Commission and Community Services Department	Pgs. 47-49	In Progress (2022)
Regul	atory											

Λ -4:-	y Itania	Climate	Interplay	Amon	ıg Otl	ner Cli	mate '	Topics	Priority	Responsible	Chapter	Chatas
Actio	n Items	Topic	WAQ	HS	F	Е	Ι	NR	Priority	Party	Reference	Status
41	Revise land use regulations to incorporate climate change considerations for future development	WAQ	X				X	X	I	Planning Department	Pgs. 10-11	In Progress (2022)
42	Revisit and revise impervious surface thresholds and stormwater regulatory measures as necessary	WAQ	X				X	X	S	Energy Commission and Planning Department	Pg. 15	In Progress (2022)
43	Explore land use regulatory options that would encourage local food production ('agrihoods'), community gardens, and additional conservation land to be built within new residential subdivision housing developments in appropriate areas	F			X		X		S	Planning Department	Pgs. 22-24	To Be Reviewed
44	Conduct a regulatory audit of the City's existing site regulations to ensure that future electric vehicle charging stations are allowed and can be installed/located, as well as encourage the development of additional electric vehicle infrastructure as future demand dictates	E				X	X		S	Planning Department	Pg. 332	Completed 2019
45	Consider adopting a property tax exemption or providing incentives to property owners in order to promote alternative energy sources, and facilitate future investments in energy efficient upgrades and reduction efforts	E				X	X		S	City Council	Pgs. 30-31	Completed 2019
46	Compare the City's current floodplain ordinance with the Office of Strategic Initiative's (OSI) updated model ordinance to ensure regulations and performance standards are adequate	I		X			X		S	Planning Department	Pgs. 34-36	Completed 2021
47	Explore regulatory options that would allow the City Council to initiate mandatory water restrictions on private and public property, as deemed appropriate, during a prolonged drought	WAQ	X	X				X	I	Utilities Commission and City Council	Page 11	Completed 2018

CONSERVATION AND OPEN SPACE RECOMMENDATIONS

Adopted March 27, 2012

Themes and Vision:

Overall Goal: Protect and manage Dover's valuable Open Space resources.

- Objective 1: Identify and pursue permanent legal protection of key open space areas based upon a systematic inventory and evaluation of Dover's natural resources.
- Objective 2: Where possible, link open space areas and recreation facilities in an effort to establish an integrated network of resources.
- Objective 3: Improve, protect and encourage public access to Dover's natural resource areas.
- Objective 4: Encourage all new developments to protect and where possible, enhance valuable natural and open space resources.
- Objective 5: Encourage public/private partnerships between the City and land protection groups such as state and federal agencies and private land trusts.

0%

Open Space

100%

Accomplishment Summary:

Acted Upon	In Progress	To Be Reviewed	Total
6	0	0	6

Recommendations and Implementation Plan - Conservation and Open Space

	Goal/Action	Priority	Responsibility	Chapter Reference	Status
1	Modify Acquisition Criteria	Immediate	Open Lands Committee	Pg. 17	Completed 2016
2	Improve protection of Bouchard and Hughes Wellheads	Short	Planning and Community Services	Pg. 17	Completed 2018
3	Evaluate city-owned tracts for conservation value and permanent protection	Immediate	Conservation Commission	Pg. 18	Completed 2017
4	Raise public awareness of accessible conservation lands	Immediate	Conservation Commission Planning	Pg. 18	Ongoing
5	Re-invigorate the Conservation Commission	Ongoing	Conservation Commission	Pg. 18	Completed 2014
6	Re-invigorate the Open Lands Committee	Ongoing	Open Lands Committee	Pg. 18	Completed 2014

RECREATION RECOMMENDATIONS

Adopted May 6, 2020

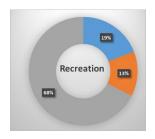
GOALS

Dover:

- Provides a broad range of recreational facilities and programming opportunities for the citizens of Dover now and in the future.
- Guarantees that recreational facilities and programming opportunities are appropriately designed to include people of all ages and abilities regardless of their economic status.
- Develops creative solutions to integrate public art, in various forms, throughout the community.
- Thinks creatively in its approach to each obstacle facing recreation, not only to meet public expectations but to exceed them.
- Maintains all existing parks, athletic fields, and facilities in an efficient and timely manner.
- Enhances its parks, facilities, and programming in a way that meets current needs and anticipates changes in demand and preference.
- Promotes its recreational assets, programs, plans, and achievements through innovative methods.

Accomplishment Summary:

		<u> </u>	
Acted Upon	In Progress	To Be Reviewed	Total
30	21	106	157



Implementation Matrix I

Actio	on Items	Arts Commission Goal(s)	Time- frame	Ongoing Actions	Responsible Party	Chapter Reference	Status
Gen	eral Operations and Maintenance						
Goal	1: Ensure high quality, safe, accessible, and well-maintained public recreation opportunities.						
1.	Establish an inspection checklist and operations and maintenance schedule for all City-owned recreation facilities to provide guidance to Community Services on estimated repair and replacement costs and timeframes.	I, F	I	Ongoing	Recreation & Community Services	Pages 7- 8 Pages 33- 34 Page 41	In Progress (2022)
2.	Investigate the feasibility of becoming a Commission for Accreditation of Park and Recreation Agencies (CAPRA) community.	-	L	-	Recreation	Page 34	To be Reviewed
3.	Conduct safety audits for City-owned recreation facilities to develop recommendations on ways to improve park designs, as well as operational and programming solutions to improve safety.	-	I	Ongoing	Recreation & Community Services	Pages 7- 8 Page 12 Page 33 Page 41	In Progress (2022)
4.	Develop a tree maintenance plan for each City park (move to community facilities chapter update).	-	I	-	Community Services	-	To be Reviewed
5.	Promote existing ways for the public to report problems quickly and easily or alert the City on any ongoing issues with recreational facilities using available technology (phone apps, QR codes, etc.).	-	I	Ongoing	Planning & Recreation	Page 12 Page 33 Page 41	To be Reviewed
Goal	2: Guarantee successful implementation of operations and maintenance strategies.						
6.	Increase organization capacity by hiring a full-time individual to supervise all park development, maintenance, and programming. Responsibilities will include the regular inspection of parks, and addressing issues such as repairing park elements, safety, graffiti, vandalism, storm damage, etc. This person should meet at least one of the following criteria: certified playground safety inspector and/or licensed arborist.	-	S	-	Recreation	Pages 7- 8 Page 12 Pages 33- 34 Page 41	To be Reviewed
7.	Partner with the High School to engage students participating in agriculture/horticulture classes, athletic leadership, recreation activities and clubs, or community-based internships to assist the City with park maintenance.	-	S	Ongoing	Recreation & SAU	Pages 7- 8 Page 34 Page 41	To be Reviewed
8.	Consider revising the operating rules of the Recreation Advisory Board to place a greater emphasis on monitoring and assessing park facilities.	-	I	-	Recreation	Pages 7- 8 Page 34 Page 41	Complete 2021

Timeframe Arts Commission Goals Ongoing Actions

CP: Cultural Plan I: Installations (public art) Funding

F:

Partnerships Awareness

Immediate: Actions which should be undertaken in 1-2 year S: Short: Actions which should be undertaken in 3-5 years

L: Long: Actions which will take more than 5 years to initiate and

Actions which are already being carried out or will need to be to be carried out as a continuous activity after implementation

Actio	on Items	Arts Commission Goal(s)	Time- frame	Ongoing Actions	Responsible Party	Chapter Reference	Status
9.	Collaborate with the University of New Hampshire to coordinate with student groups enrolled in urban planning programs, as well as those seeking a degree in arboriculture or other forestry studies to assist the City with tree maintenance.	-	L	-	Recreation & Community Services	Pages 7- 8 Page 34 Page 41	To be Reviewed
Pror	notion						
Goal	1: Raise awareness on existing art and recreational activities and explore future opportunities						
10.	Create and install signage at each City park that establishes a recognizable and consistent brand throughout the City's park system. Every sign should have consistent elements, such as fonts, colors, and design styles, yet each sign should be unique. The City should consider engaging with local artists on the designs and should dovetail this effort with the existing wayfinding project.	I, P, A	I	-	Recreation, Art Commissio n, and Planning	Page 15 Page 33 Pages 39- 41 Page 44	Complete 2021
11.	Construct and install informational kiosks at each City-owned park. Information should include, but is not limited to a map, photos, and legend/key that defines the appropriate uses and activities of each park. The City should consider using icons that have already been developed by the Arts Commission as part of ongoing marketing efforts.	Р, А	S	-	Recreation, Art Commissio n, and Planning	Page 15 Pages 39- 41	Complete 2021
12.	Use spatial information, photos, and specific park data developed as part of the master plan to update the recreation page on the City website.	-	I	-	Recreation	Pages 39- 40	To be Reviewed
13.	Use social media and other online channels outside of the City website to provide information about programming and amenities for each park and facility to residents and visitors. A future phase could be to develop a mobile application that ties the website to the informational kiosks at each park.	-	S	-	Recreation	Page 12 Page 15 Pages 39- 40	To be Reviewed
14.	Organize a forum for arts organizations and venues to collaborate and share resources.	CP, I, F, P, A		-	Arts Commissio n	Appendix D	To be Reviewed
15.	Organize a study of the economic impact and contributions the arts play in the community.	CP, I, F, P, A		-	Arts Commissio n	Appendix D	In Progress (2023)
16.	Establish a plan for future public art installations and places of cultural significance.	CP, I, F, P, A		-	Arts Commissio n	Appendix D	To be Reviewed

F:

P:

A:

Actio	on Items	Arts Commission Goal(s)	Time- frame	Ongoing Actions	Responsible Party	Chapter Reference	Status
17.	Organize public art to commemorate the City's 400th anniversary.	CP, I, F, P, A		-	Arts Commissio n	Appendix D	In Progress (2023)
18.	Foster a partnership between the Planning Department and the Arts Commission to ensure that public art is encouraged in every public project.	CP, I, F, P, A		-	Arts Commissio n	Appendix D	Ongoing
19.	Utilize public parks as locations for art locations, allowing the access to art throughout the City.	CP, I, F, P, A		-	Arts Commissio n	Appendix D	To be Reviewed
Goal	2: Expand the knowledge and use of existing recreational programming and public art						
20.	Use cable channel 22, local newspapers or radio, the Dover Download, social media (Facebook, Twitter, Instagram) etc. and other new and creative marketing techniques to promote special events, recreation programs and activities, and opportunities for residents to volunteer.	A	I	Ongoing	Recreation	Pages 39- 40	Ongoing
21.	Establish a yearly "Parks and Recreation Day" that can be used to: 1) highlight the work of municipal staff and other park and recreation professionals; 2) promote the value of the City's park system to the community at large; and 3) showcase international sporting opportunities that are played in other countries offered by the City to promote the benefits of cultural diversity (i.e. cricket league at Long Hill Park).	СР	I	Ongoing	Recreation	Page 9 Pages 39- 40 Page 42	To be Reviewed
22.	Build a school-community partnership with the School District to ensure parents and families are aware of City recreational parks, facilities, and ongoing programming.	-	S	Ongoing	Recreation & SAU	Pages 39- 40	Ongoing
23.	Inventory arts and cultural assets and create a GIS layer.	CP, I, F, P, A		-	Arts Commissio n	Appendix D	Complete 2021
24.	Establish the Performing Arts Space in the City as a Performing Arts Center for the community.	CP, I, F, P, A		-	Arts Commissio n	Appendix D	To be Reviewed
25.	Create toolkit to provide information and resources internally and externally.	CP, I, F, P, A		-	Arts Commissio n	Appendix D	To be Reviewed
26.	Encourage citizens and community at large to contribute their thoughts and goals for arts in the City by creating a public and digital forum.	CP, I, F, P, A		-	Arts Commissio n	Appendix D	To be Reviewed

CP: Cultural Plan I: Installations (public art) Funding

F:

Partnerships Awareness

P:

A:

Immediate: Actions which should be undertaken in 1-2 year

Short: Actions which should be undertaken in 3-5 years S: L: Long: Actions which will take more than 5 years to initiate and

Actio	on Items	Arts Commission Goal(s)	Time- frame	Ongoing Actions	Responsible Party	Chapter Reference	Status
27.	Update Arts Commission website.	CP, I, F, P, A		-	Arts Commissio n	Appendix D	To be Reviewed
28.	Explore new ways to target seniors to increase participation in programming designed for older adults such as exercise classes; field trips, tours, and vacations; arts and crafts classes; group walks; opportunities to volunteer; and special events and festivals.	CP, I, F, P, A	I	Ongoing	Recreation	Page 8 Page 40	To be Reviewed
29.	Create a marketing video in conjunction with the Recreation and Economic Development Departments to be featured on "Made in Dover" to highlight all the intrinsic environmental, aesthetic, and recreational benefits of the City's parks.	-	S	-	Planning & Recreation	Pages 39- 40	To be Reviewed
Reg	ulations, Policies, and Procedures						
Goal	1: Strengthen public and private partnerships to assist with ongoing park maintenance						
30.	Explore creative ways to expand City programs and services to attract new groups of volunteers of all ages and cultural backgrounds. For example, if the City were to promote edible landscaping ("foodscaping") or community garden opportunities it would likely entice participants interested in recreational gardening, food production, health, and community building.	-	L	-	Community Services & Recreation	Pages 7- 8 Pages 11- 12 Page 34 Page 41	To be Reviewed
31.	Investigate opportunities to involve local businesses who wish to sponsor or raise money for nearby parks in need of maintenance. This may include but is not limited to adopting a spot, installing memorial plaques, direct donations, or some other fundraising initiative.	-	I	Ongoing	Recreation	Pages 7- 8 Page 34 Page 41	To be Reviewed
32	Partner with Dover Main Street to help fill vacancies for the Adopt-A-Spot program to sustain maintenance of these areas.	-	I	Ongoing	Community Services & Recreation	Pages 7- 8 Pages 33- 34 Page 41	To be Reviewed
33.	Place a "how to get involved" tab on the recreation website, as well as on the informational signs at all City parks and facilities.	-	S	-	Recreation	Pages 39- 40	To be Reviewed
Goal	2: Better coordinate the use and maintenance of City- and school-owned athletic fields						
34.	Implement findings from the feasibility study on various athletic fields.	-	I	Ongoing	Community Services & Recreation	Page 5	To be Reviewed

CP:

I:

F:

Actio	on Items	Arts Commission Goal(s)	Time- frame	Ongoing Actions	Responsible Party	Chapter Reference	Status
35.	Hold quarterly meetings between Recreation Department staff and School Department staff.	-	I	Ongoing	Recreation & SAU	Pages 39- 40	To be Reviewed
36.	Explore the use of scheduling and/or mapping software that would improve the accessibility to the public on which City- and school-owned fields were available for use.	-	L	-	Recreation & SAU	Pages 39- 40	To be Reviewed
Goal	3: Maximize efficiency between Recreation Department and Community Services						
37.	Use existing park enhancement guidance, which may include white papers, case studies, and/or reports, during park development or rehabilitation to address park challenges.	-	I	-	Recreation	Page 5	To be Reviewed
38.	Improve communication between Recreation Department and Community Services by ensuring that Recreation Department staff are included in the Community Services' monthly supervisory meetings.	-	I	Ongoing	Recreation & Community Services	Page 14	In Progress (2022)

Implementation Matrix II: Capital Improvements Projects

		Arts Commission Goal(s)	Timeframe /Ongoing	Responsible Party	Funding Mechanism	Chapter Reference	Status
Pocket Parks							
Fish Ladder Park							
Location: This small, linear park, l	ocated in the center of downtown Dover, is adjacent to the	Cochecho River	near the dam				
Existing Amenities & Programming	Several benches and a walkway that provide a viewing ar	ea of the falls and	d the fish ladd	er. A new retainin	ng wall was construc	ted in 2019.	
General Maintenance Needs	Plant non-invasive vegetation or ivy on the retaining wall.	-	I	Community Services	All elements of	Pages 40-	In Progress (2022)
Capital Projects	Install educational sign that provides information on the fish ladder, shade options, and more benches for seating.	-	S	Community Services	this project are funded with money allocated	41 Page 43; Appendix	In Progress (2022)
Cultural Recreation Projects	LED lighting on the falls.	I	S	Arts Commission	as part of the wall rehab.	В	In Progress (2022)
Immigrants Park							
Location: This small park is locate	ed downtown on Main Street.						

Arts Commission Goals Timeframe Ongoing Actions

CP: Cultural Plan
I: Installations (public art)
F: Funding

Partnerships Awareness I: Immediate: Actions which should be undertaken in 1-2 year
S: Short: Actions which should be undertaken in 3-5 years

L: Long: Actions which will take more than 5 years to initiate and

		Arts Commission Goal(s)	Timeframe /Ongoing	Responsible Party	Funding Mechanism	Chapter Reference	Status
Existing Amenities & Programming	Several benches and a grassy area to relax and enjoy the fl	owers.					
General Maintenance Needs	Continue to provide landscaping and maintenance.	-	Ongoing	Community Services	CS Operating Budget	Pages 7- 8 Pages 33- 34 Page 41	Ongoing
Cultural Recreation Projects	Add historic marker or cultural plaque to invoke civic pride and to promote diversity in the City.	I, A	S	Arts Commission	CS Operating Budget or Cap. Reserve	Page 15 Pages 39- 40	To be Reviewed
Veteran's Park							
Location: A new park to honor al	ll veterans with etched bricks, granite stones, and paver ston	es is located on	the front lawn	of the McConne	ll Center.		
Existing Amenities & Programming	Two large seat walls engraved with a dedication from the benches for people who have wheelchairs. Tree plantings				ng several seating are	eas alongside	
General Maintenance Needs	Continue to provide landscaping and maintenance.	-	Ongoing	Community Services	CS Operating Budget	Pages 7- 8 Pages 33- 34 Page 41	Ongoing
Cultural Recreation Projects	Create maps to connect this park to the other veteran memorials throughout the City.	A	I	Planning & Recreation	CIP Wayfinding Project	Pages 39- 40	Complete 2021
Waldron Courtyard							
Location: This brick courtyard is s	situated between downtown retail buildings on Central Aven	ue.					
Existing Amenities & Programming	Shade from the tree canopy overhead provides a great pla provide seating and a people friendly space. One of the "					s and chairs	
General Maintenance Needs	Maintain regular trash maintenance (there are four trash barrels at this site downtown).	-	Ongoing	Community Services	CS Solid Waste Contract	Pages 7- 8 Pages 33- 34 Page 41	Ongoing
Cultural Recreation Projects	Ideal location for dual purpose bike rack art project.	I	Ι	Arts Commission	Grant	Page 45	Complete 2021
Tot Lots							
Alden Woods							

CP: Cultural Plan
I: Installations (public art)
F: Funding

P: Partnerships A: Awareness I: Immediate: Actions which should be undertaken in 1-2 year
S: Short: Actions which should be undertaken in 3-5 years

L: Long: Actions which will take more than 5 years to initiate and

		Arts Commission Goal(s)	Timeframe /Ongoing	Responsible Party	Funding Mechanism	Chapter Reference	Status
Location: This small playground is	s located on Cottonwood Drive in the north end of the City	and was installe	ed at the same	time as the reside	ntial homes surrour	nding it.	
Existing Amenities & Programming	A picnic table, swing set, and climbing apparatus with wo	ood chips on the	ground surfac	e.			
General Maintenance Needs	Additional wood chips are needed as the plastic lining is starting to show in several places.	-	S	Community Services	CS Operating Budget	Appendix C	In Progress (2022)
Overlook Drive							
Location: This small playground v	was installed at the same time as the group of residential hor	nes and is locate	d on Overlook	Drive in the sou	th end of Dover.		
Existing Amenities & Programming	A climbing structure, swings, and a picnic table. A wood playground equipment.	fence borders th	e playground a	along the front an	nd wood chips surro	ound the	
General Maintenance Needs	Portions of the fence have collapsed and needs to be replaced, additional wood chips and leaf pickup is needed, and minor erosion issues needs to be addressed.	-	I	Community Services	Cap. Reserve	Appendix C	Completed (2020)
Neighborhood Parks	•						
Amanda Howard Park							
Location: This small half-acre neig	ghborhood park is located at Elmwood and Fairview Avenu	ie					
Existing Amenities & Programming	A slide and a swing set. Pleasant place to sit in the shade	of the tall Pine t	rees and relax.				
General Maintenance Needs	Continue with regular maintenance and clear broken branches. A dog waste bag system is needed.	-	I	Community Services	CS Operating Budget	Pages 7- 8 Pages 33- 34 Pages 40- 41	Complete 2021
Capital Projects	The slide and swings need to be replaced with updated versions and a few new benches for users to sit and relax.	-	I	Recreation	Cap. Reserve	Appendix C	Complete 2021
Applevale Park		•			•		
Location: This two-acre park is tu	cked behind a series of homes in this neighborhood off Do	ver Point Road.					

CP: Cultural Plan
I: Installations (public art)
F: Funding

Partnerships Awareness

P:

A:

I: Immediate: Actions which should be undertaken in 1-2 year
S: Short: Actions which should be undertaken in 3-5 years

L: Long: Actions which will take more than 5 years to initiate and

		Arts Commission Goal(s)	Timeframe /Ongoing	Responsible Party	Funding Mechanism	Chapter Reference	Status
Existing Amenities & Programming	A basketball court, playground equipment, shade trees, as	nd open lawn are	ea.				
General Maintenance Needs	The right of the way to enter the park should be defined or made clearer to separate backyard of neighbors.	-	S	Community Services	Cap. Reserve	2009 MP Appendix C	To be Reviewed
Conital Projects	A more welcoming entrance to the park is needed.	-	S	Recreation	CIP-Wayfinding Project	2009 MP Appendix C	Complete 2021
Capital Projects	Additional seating and repairs to the basketball courts, backboards, and rims are needed.	-	S	Community Services	Cap. Reserve	2009 MP Appendix C	To be Reviewed
Hancock Park							
Location: This half-acre park is loc	cated on Hancock Street						
Existing Amenities & Programming	A half basketball court, pavilion with picnic tables (3), be equipment. A gravel walking path surrounds the park.	nches (4), open l	awn area, and	a variety of age a	ppropriate playgrou	nd	
General Maintenance Needs	Improve the walking path. Graffiti on picnic tables and litter (clothes, beer/soda cans, etc.) needs to be addressed.	-	S	Community Services	Cap. Reserve	Appendix C	To be Reviewed
Capital Projects	Repair or replace water fountain to ensure functionality.	-	S	Community Services	Cap. Reserve	Appendix C	To be Reviewed
Morningside Park							
Location: This just over one-and-a	a-half-acre park is nestled in the center of the residential neighbors.	ghborhood locat	ed on Riverda	le Avenue.			
Existing Amenities & Programming	One multi-use field, playground equipment, a pavilion sit many recreational sports such as ultimate frisbee, footbal		en lawn areas.	The open green	space provides a pla	ce to enjoy	
General Maintenance Needs	Continue to provide landscaping and maintenance.	-	Ongoing	Community Services	CS Operating Budget	Pages 7- 8 Pages 33- 34 Page 41	To be Reviewed
Capital Projects	Install wood guardrail to clearly mark designated face- in parking areas on the grass as a safety measure.	-	S	Community Services	Cap. Reserve	2009 MP Appendix C	To be Reviewed

CP: Cultural Plan
I: Installations (public art)
F: Funding

P: Partnerships A: Awareness I: Immediate: Actions which should be undertaken in 1-2 year
S: Short: Actions which should be undertaken in 3-5 years

L: Long: Actions which will take more than 5 years to initiate and

		Arts Commission Goal(s)	Timeframe /Ongoing	Responsible Party	Funding Mechanism	Chapter Reference	Status
	The tether ball pole should be removed, and the slide, swings, and playground equipment all need to be replaced with updated versions.	-	L	Community Services	Cap. Reserve/ Impact Fees	2009 MP Appendix C	Complete 2020
Park Street Park							
Location: A one-acre park border	red by Park Street and East Concord Street.						
Existing Amenities & Programming	A small multi-use field, half basketball court, playground	equipment, and	benches surro	und the park.			
General Maintenance Needs	Graffiti on playground equipment needs to be removed. Several trees appear to have died and should be replaced.	-	S	Community Services	CS Operating Budget	Appendix C	To be Reviewed
Spruce Lane Park							
Location: Open space located bet	ween 40 and 46 Spruce Lane.						
Existing Amenities & Programming	Large open, green space to throw a frisbee, play catch, we backstop in the corner of the park for baseball/wiffleball		other inform	al sports on a larg	ge open field. There	is a small	
General Maintenance Needs	Open space needs to be reseeded (mostly dirt).	-	S	Community Services	CS Operating Budget	Appendix C	To be Reviewed
Capital Projects	Host a neighborhood visioning charrette to determine what amenities, if any, are needed to improve this park.	-	L	Planning	Rec Operating Budget	Appendix C	To be Reviewed
Community Parks							
Bellamy Park							
Location: This 33-acre park is one	e of Dover's "natural setting" parks located on Bellamy Road	d across from Do	over High Sch	ool			
Existing Amenities & Programming	The Bellamy River meanders through the woodlands and regular use by those enjoying the Disc Golf course. Facili playground equipment. The building in the park is used that as well as cross-country skiing.	ities on the prop	erty include ar	area for picnics,	a walking/jogging a	rea, and	
General Maintenance Needs	Removal of existing invasive species (Choke Cherry, Locusts, and Barberry), graffiti, downed trees, litter in parking lot, and selective pruning of dead trees is needed.	-	I	Community Services	CS Operating Budget or volunteers	2009 MP Appendix C	To be Reviewed

CP: Cultural Plan
I: Installations (public art)
F: Funding

Partnerships Awareness

P:

A:

I: Immediate: Actions which should be undertaken in 1-2 year
S: Short: Actions which should be undertaken in 3-5 years

L: Long: Actions which will take more than 5 years to initiate and

		Arts Commission Goal(s)	Timeframe /Ongoing	Responsible Party	Funding Mechanism	Chapter Reference	Status
	Granite around edge of the parking area needs to be reset.	-	I	Community Services	Cap. Reserve	2009 MP Appendix C	To be Reviewed
Capital Projects	Develop a plan that lays out additional uses on the property (trails for hiking, biking, cross country skiing, etc.) as part of Phase IV of the Community Trail project.	-	S	Planning	Cap. Reserve /TAP Grant	2009 MP Appendix C	In Progress (2022)
Cultural Recreation Projects	Ideal location for dual purpose bike rack art project.	Ι	S	Arts Commission	Arts Commission Grant	Page 45	To be Reviewed
Community Trail							
	trail with access points at Watson Road, Whittier Street, Fo	urth Street, the T	Transportation	Center (train stat	ion), Washington S	treet,	
Folsom Street, Silver Street, Fisher	Street, and Rutland Street. The trail provides "green" transportation connections and	4	C 1. 1 11 1		1 C.1 1		
Existing Amenities & Programming	follows the Cochecho and Bellamy Rivers. In the winter, skiing, and pulling children in sleds.						
General Maintenance Needs	Continue with trash pickup and address graffiti issues.	-	Ongoing	Community Services	CS Operating Budget or Volunteers	Pages 7- 8 Pages 33- 34 Page 41 Appendix B	Ongoing
	Address safety issues by improved lighting, and the installation of police cameras or call boxes.	-	L	Planning and Recreation	Impact Fees	Pages 39- 40 Appendix B	In Progress (2022)
Capital Projects	Increase organized activities such as running/walking and cross-country skiing clubs.	-	I	Recreation	N/A	Page 8 Appendix B	Ongoing
	Additional benches and trash cans are needed at trailheads	-	S	Planning and Recreation	TAP Project or Donations	Page 40 Appendix B	Complete 2021
Cultural Recreation Projects	Add sculptures and nature-based art along rural sections of the trail. Partner with NHDOT to explore	I	L	Arts Commission	Arts Commission Grant	Page 37 Page 43 Page 47	Complete 2021

CP: Cultural Plan
I: Installations (public art)
F: Funding

P: Partnerships A: Awareness I: Immediate: Actions which should be undertaken in 1-2 year
S: Short: Actions which should be undertaken in 3-5 years

L: Long: Actions which will take more than 5 years to initiate and

		Arts Commission Goal(s)	Timeframe /Ongoing	Responsible Party	Funding Mechanism	Chapter Reference	Status
	feasibility of potential mural under the Route 16 overpass.					Appendix B	
	Brainstorm ideas for geographical or historical markers along route.	I, A	L	Arts Commission	Arts Commission Grant	Pages 39- 41	Complete 2021
	Add public art feature on the trestle bridge.	I	L	Arts Commission	Arts Commission Grant	Page 43 Page 47 Appendix B	To be Reviewed
Cochecho River Walk							
Location: The River Walk crosses	the Cochecho River at the Mary Makem Bridge then winds	through the rive	rside Henry L	aw Park and the o	downtown.		
Existing Amenities & Programming	A footbridge and picnic areas. The planned waterfront de Cochecho River Walk to Maglaras Park.	evelopment is a f	antastic oppor	tunity to extend t	the greenbelt create	d by the	
General Maintenance Needs	Several benches need repairs, as does the roof of the picnic structures.	-	I	Community Services	Cap. Reserve	Appendix C	To be Reviewed
Capital Projects	Address safety issues by improved lighting, and the installation of police cameras or call boxes.	-	L	Recreation	Impact fees	Page 39 Appendix B	To be Reviewed
,	Repair or replace water fountain to ensure functionality.	-	I	Community Services	Cap. Reserve	Appendix C	To be Reviewed
Cultural Recreation Projects	Incorporate public art into pedestrian connectivity with Henry Law, the planned waterfront park, and Maglaras Park.	-	L	Planning	Grant	Appendix B	To be Reviewed
Dover Skate Park							
Location: The Dover Skatepark is	currently located on River Street at the east end of Henry I	aw Park; howev	er, is likely to l	e moving to Gup	ppey Park		
Existing Amenities & Programming	The facility includes ramps and obstacles utilized by peop	ole on skateboard	ls, and in-line	skates. Bikes are 1	not allowed in the p	oark.	
Cultural Recreation Projects	The new park may be a good location for a graffiti wall.	I	L	Arts Commission	Grant	Page 46 Appendix B	In Progress (2022)
Garrison Hill Park	•				<u>'</u>		

CP: Cultural Plan I: Installations (public art) F: Funding

Partnerships A: Awareness

P:

Immediate: Actions which should be undertaken in 1-2 year Short: Actions which should be undertaken in 3-5 years S:

L: Long: Actions which will take more than 5 years to initiate and

		Arts Commission Goal(s)	Timeframe /Ongoing	Responsible Party	Funding Mechanism	Chapter Reference	Status
Location: Garrison Hill's 300-foo	t summit is located on fifty-five-acre park on Abbey Sawyer	Memorial Highy	way near Went	tworth Douglass I	Hospital.		
Existing Amenities & Programming	Playground equipment, covered picnic pavilion, and towe located in the park (access is one street north on Old Rol following a row of trees up the hill. Sledding also takes pl	linsford Road). 7	The sledding sl	lope and snowboa	ard slope are separa		
General Maintenance Needs	Continue to clean up trails, trash, graffiti, and more frequent police patrols in the evening is recommended.	-	I	Recreation and Police	CS Operating Budget	2009 MP Appendix C	To be Reviewed
Capital Projects	Improvements to the playground, seating, lighting, as well as clearer signage for sledding and walking trails is needed.	-	S	Recreation	Cap. Reserve	2009 MP Pages 40- 41	In Progress (2023)
1 ,	The tower needs to be repainted and a permanent security camera should be considered.	-	Ι	Community Services	CIP or Cap. Reserve	2009 MP	In Progress (2023)
	Investigate the feasibility of a large mural on top of the water tank.	I	L	Arts Commission	Arts Commission Grant	Page 43-44 Page 47	To be Reviewed
Cultural Recreation Projects	Ideal location for dual purpose bike rack art project.	I	S	Arts Commission	Arts Commission Grant	Page 45	To be Reviewed
Guppey Park						•	
Location: The thirty-nine-acre par	k is located at the corner of Oak Street and Portland Avenu	e.					
Existing Amenities & Programming	Contains the Dover Ice Arena, a year-round ice arena wit park also includes a 50-meter outdoor pool, approximatel sand volleyball court, and pavilion located near the outdo	y 25 acres of wo					
General Maintenance Needs	Implement a rebranding and marking campaign as a sports complex.	-	S	Planning & Recreation	Rec Operating Budget	2009 MP	Complete 2021
	Improve overall site walkability between Guppey Park, the Dover Ice Arena, and Jenny Thompson Pool by creating public access pathways that connect all three recreational opportunities as one large sports complex	-	S	Planning & Community Services	Cap. Reserve	Appendix B	To be Reviewed
Capital Projects	The volleyball court needs to be upgraded.	-	I	Recreation	Cap. Reserve	Appendix B	To be Reviewed
	The addition of a bocce court would be a unique feature.	-	S	Recreation	Impact Fees	Page 12 Appendix B	To be Reviewed

Timeframe Ongoing Actions Arts Commission Goals

CP: Cultural Plan I: Installations (public art) F: Funding

Partnerships A: Awareness

P:

Immediate: Actions which should be undertaken in 1-2 year S: Short: Actions which should be undertaken in 3-5 years

L: Long: Actions which will take more than 5 years to initiate and

		Arts Commission Goal(s)	Timeframe /Ongoing	Responsible Party	Funding Mechanism	Chapter Reference	Status
	May be a good location for a temporary outdoor skating rink due to its proximity to the ice arena and access to a Zamboni.	-	L	Recreation	Impact Fees	Page 36 Page 41 Appendix B	To be Reviewed
Henry Law Park							
Location: The six-acre park is loca	ated between Henry Law Ave and River Street in the downto	own.					
Existing Amenities & Programming	With approximately 1,200 feet of frontage on the Cochec facilities. The park includes the Children's Museum of No also has a brand-new playground, open space, shelters (2). The planned waterfront development is a fantastic opportunity of the control of the cont	ew Hampshire, F with picnic tabl	Rotary Arts Pares, and a view	vilion, and the Doing platform over	over indoor swimmi looking the Cochec	ng pool. It ho River.	
General Maintenance Needs	General improvements to the park, including better lighting, sidewalk maintenance, trash management, and more police presence after dark, is needed.	-	I	Community Services	Impact Fees	Pages 39- 41 Appendix B	To be Reviewed
Capital Projects	The existing canoe launch is in poor condition; with the new paddle dock on the waterfront, the City should fence off this launch down to waterfront park.	-	S	Community Services	Cap. Reserve	Appendix C	To be Reviewed
	Provide temporary hammocks and outdoor games (corn hole, chess/checkers, etc.).	I	L	Recreation	Impact Fees	Page 41 Appendix B	To be Reviewed
	Incorporate outdoor shade structures.	I	L	Recreation	Impact Fees or Donation	Page 40 Appendix B	To be Reviewed
Cultural Recreation Projects	Incorporate additional programming such as exercise classes in the park, options for food trucks, and outdoor movies.	СР	S	Recreation	Rec Operating Budget	Page 5 Page 11 Page 40 Appendix B	To be Reviewed
	Incorporate public art into pedestrian connectivity with the planned waterfront park and Maglaras Park.	-	S	Planning	Site Plan Requirements	Page 47 Appendix B	To be Reviewed
Joe Parks' Gardens							
Location: Part of the Cochecho R	Liverwalk Park, this section follows the Cochecho River from	the Central Ave	e bridge.				

CP: Cultural Plan
I: Installations (public art)
F: Funding

Partnerships Awareness

P:

I: Immediate: Actions which should be undertaken in 1-2 year
S: Short: Actions which should be undertaken in 3-5 years

L: Long: Actions which will take more than 5 years to initiate and

		Arts Commission Goal(s)	Timeframe /Ongoing	Responsible Party	Funding Mechanism	Chapter Reference	Status
Existing Amenities & Programming	Highlighted by a variety of rhododendrons, its path along	g the river is a tra	anquil spot for	lunch or relaxation	on		
General Maintenance Needs	Continue to provide landscaping and maintenance.	-	Ongoing	Community Services	CS Operating Budget	Pages 7- 8 Pages 33- 34 Page 41	To be Reviewed
	Remove invasive species growing along this section of the trail.	-	I	Community Services	CS Operating Budget	Appendix C	To be Reviewed
Capital Projects	The section of the Riverwalk adjacent to Waldron Towers just ends and should be improved. The City should explore ways to connect to the community trail, or at the very least provide better signage to guide users.	-	L	Planning	Cap. Reserve	Page 16 Page 19 Page 39 Appendix	To be Reviewed
Long Hill Memorial Park							
Location: This twelve-acre park is	in north Dover on Long Hill Road.						
Existing Amenities & Programming		This is the only designated dog park in the City. It also has one large multi-use field, two tennis courts, and one basketball court. In addition, the area also provides playground equipment, a natural wooded area, and an area designated for picnics.					
General Maintenance Needs	Maintenance to the northside of tennis courts, playground repairs, drainage issues near dog area, and tree pruning to provide better vision from parking lot.	-	S	Community Services	Cap. Reserve	2009 MP Appendix C	To be Reviewed
	This park is not widely known and would benefit from a rebranding and marking campaign.	-	S	Planning & Recreation	Rec Operating Budget	Pages 39- 40	To be Reviewed
	Extend the current parking area into the park towards the basketball court to add another 6 to 8 spaces. Create angle or head in parking along Longhill Road adjacent to the tennis courts.	-	L	Recreation and Community Services	Cap. Reserve	Page 33 Rec Plans	To be Reviewed
Capital Projects	Work out a lease with the owners of the building on Old Rochester Road that abuts the Dog Park to use some of their existing parking lot. Add a gate on that side to allow a closer way to access that part of the park.	-	S	Recreation and Community Services	Rec Operating Budget	Page 33 Rec Plans	To be Reviewed
	Repair or replace water fountain to ensure functionality.	-	S	Community Services	CS Operating Budget	Appendix C	To be Reviewed

CP: Cultural Plan
I: Installations (public art)
F: Funding

P: Partnerships A: Awareness I: Immediate: Actions which should be undertaken in 1-2 year
S: Short: Actions which should be undertaken in 3-5 years

L: Long: Actions which will take more than 5 years to initiate and

		Arts Commission Goal(s)	Timeframe /Ongoing	Responsible Party	Funding Mechanism	Chapter Reference	Status
Cultural Recreation Projects	Promote the NH Cricket league that plays at this park to showcase multi-national sports.	CP, A	S	Recreation	Rec Operating Budget	Page 9 Pages 39- 40 Page 42	To be Reviewed
Maglaras Park		1	•	I	1		
Location: This twenty-nine-acre p	ark is located off Towne Drive.						
Existing Amenities & Programming	Contains two public minor league baseball fields and two	privately owned	Dover Little	League Fields.			To be Reviewed
General Maintenance Needs	Parking lot, picnic tables, and graffiti need to be addressed. The storage unit and random construction debris is unattractive and needs to be taken off site.	-	S	Community Services	TIF	Appendix C	To be Reviewed
	Explore adaptive reuse of the land that is currently the dredge cell for a self-draining, seasonal parking lot.	-	L	Recreation	TIF	Comm. Services Plan	To be Reviewed
Capital Projects	Investigate the feasibility of lights at the athletic fields.	-	L	Recreation	TIF	Page 40 Appendix B	To be Reviewed
	Explore ways to raise support for the proposed regional aquatic center.	-	L	Recreation	TIF	Page 40 Appendix B	To be Reviewed
Cultural Recreation Projects	Incorporate public art into pedestrian connectivity between the planned waterfront park and Henry Law.	I	S	Planning	Grant	Page 47 Appendix B	To be Reviewed
Rotary Gardens and Pavilion at	Henry Law Park						
Location: Part of Henry Law, this	park is located at the intersection of Washington Street and	l Henry Law Ave	enue.				
Existing Amenities & Programming	A beautiful park with walkways and many shade trees, it entertaining large crowds each summer seated in the amp				ries, farmers market	, and	
	Minor lawn maintenance and upkeep is needed.	-	Ongoing	Community Services	CS Operating Budget	Appendix C	Ongoing
General Maintenance Needs	Work with the Rotary Club to consider solutions to store tools for maintenance of gardens. Potentially utilize storage that is near the playground.	-	I	Recreation	N/A	Pages 7- 8 Pages 33- 34 Page 41	To be Reviewed

CP: Cultural Plan
I: Installations (public art)
F: Funding

P: Partnerships A: Awareness I: Immediate: Actions which should be undertaken in 1-2 year

S: Short: Actions which should be undertaken in 3-5 years
L: Long: Actions which will take more than 5 years to initiate and

		Arts Commission Goal(s)	Timeframe /Ongoing	Responsible Party	Funding Mechanism	Chapter Reference	Status
	Increase programming at the pavilion, such as summer theater.	СР	S	Recreation	Rec Operating Budget	Page 39-40 Page 44	Complete 2021
Cultural Recreation Projects	Incorporate public art into future upkeep and potential redesign of the pavilion's façade.	I	L	Recreation & Arts Commission	Grant	Page 34	To be Reviewed
Cochecho Waterfront Park							
Location: This future park will have	re access from Washington Street and River Street.						
Existing Amenities & Programming	Use results from the park programming survey to determ	ine most approp	riate program	ideas, park amen	ities, and communit	y activities.	In Progress (2022)
Capital Projects	Park amenity ideas expressed from the public include hammocks, unique seating, accessibility to shoreline, and a place to rent kayaks (like a bike share).	-	L	Recreation	Impact Fees or Donation	Pages 40- 41 Appendix B	In Progress (2022)
	Establish a plan for art in the new waterfront park.	CP, I, F, P,	L	Arts Commission	Site Plan Requirement	Appendix D	In Progress (2022)
Cultural Recreation Projects	Incorporate public art into pedestrian connectivity between Henry Law and Maglaras Park.	I	L	Planning	Site Plan Requirement	Page 47 Appendix B	In Progress (2022)
Willand Pond Park		1				•	
Location: This 84-acre park is in the	ne northern section of Dover on New Rochester Road at th	e Somersworth	nunicipal bou	ndary.			
Existing Amenities & Programming	The park features a spring-fed natural pond with a trail an NH Division of Parks and Recreation to address flooding that includes an improved boat launch, a dedicated parking area on an overlook bluff.	g and drainage is	sues, as well as	design and deve	lop a passive recreat	ional facility	
Conord Maintonaga No. 1	Access existing walkway, road, and trails for damage and repair as needed. Boy scouts or volunteers may be resources to repair wooden walkways or bridges.	-	S	Community Services	Donation	Appendix C	To be Reviewed
General Maintenance Needs	Additional vegetation along the roadway to the new water control building is needed to improve stormwater management.	-	S	Community Services	CS Operating Budget	Appendix B	To be Reviewed
Capital Projects	Partner with Somersworth to add recreational programming including canoe/kayak rentals in the	-	S	Recreation	Rec Operating Budget	Appendix B	To be Reviewed

CP: Cultural Plan
I: Installations (public art)
F: Funding

P: Partnerships A: Awareness I: Immediate: Actions which should be undertaken in 1-2 year
S: Short: Actions which should be undertaken in 3-5 years

L: Long: Actions which will take more than 5 years to initiate and

		Arts Commission Goal(s)	Timeframe /Ongoing	Responsible Party	Funding Mechanism	Chapter Reference	Status
	summer and pond hockey and ice fishing tournaments in the winter.						
School Parks and Fields							
Dover High School							
Location: The new high school, b	uilt in 2018, is located on Alumni Drive between Route 108	and Bellamy Ro	ad.				
Existing Amenities & Programming	The campus possesses ballfields, soccer fields, a gymnasic open to the public.	ım, and a runnir	ng track. Duna	way Field (footba	and the rubberize	ed track are	
General Maintenance Needs	Strengthen relationships between the City and the School District to improve coordination on the sharing and use of athletic fields and other school resources including the new auditorium for activities and programming.	СР	I	Recreation & SAU	Rec Operating Budget and SAU Budget	Pages 39- 40	To be Reviewed
	Balance field usage to enable maintenance to be accomplished on fields in need of repair on a regular basis.	-	Ongoing	Recreation & SAU	CS Operating Budget and SAU	Pages 39- 40	To be Reviewed
0.110.1	Install artificial turf on specific athletic fields.	-	S	Recreation & SAU	CIP and SAU	Page 5 Appendix B	In Progress (2025)
Capital Projects	Conduct feasibility of lights, and the installation of a new track.	-	L	Community Services & SAU	CIP and SAU	Page 40 Appendix B	To be Reviewed
Dover Middle School							
Location: The site is located on D	aley Drive off Route 108.						
Existing Amenities & Programming	The Middle School share a variety of recreational facilitie	s with the High	School and are	e also used by the	Recreation Departm	nent.	
Carial Parisas	Strengthen relationships between the City and the School District to improve coordination on the sharing of school resources.	-	I	Community Services & SAU	Rec and SAU Operating Budgets	Pages 39- 40	Ongoing
Capital Projects	Consider unique ways to integrate middle and high school students, as well as their families through recreational activities and programs.	-	I	Recreation & SAU	Rec and SAU Operating Budgets	Page 11 Page 40	To be Reviewed

CP: Cultural Plan
I: Installations (public art)
F: Funding

P: Partnerships A: Awareness I: Immediate: Actions which should be undertaken in 1-2 year
S: Short: Actions which should be undertaken in 3-5 years

L: Long: Actions which will take more than 5 years to initiate and

		Arts Commission Goal(s)	Timeframe /Ongoing	Responsible Party	Funding Mechanism	Chapter Reference	Status	
Garrison Elementary School								
Location: The twenty-two-acre sit	te is located on Garrison Road off Back River Road.							
Existing Amenities & Programming	Two basketball courts, two tennis courts, two multi-use f	ields, a gymnasiu	ım, playground	d equipment and a	an open lawn area			
General Maintenance Needs	Engage with both elementary schools to investigate opportunities to improve communication on monthly and or seasonal activities.	-	I	Recreation & SAU	Rec and SAU Operating Budgets	Pages 39- 40	To be Reviewed	
	Explore additional summer camps to include baseball and softball.	-	S	Recreation & SAU	Rec and SAU Operating Budgets	Page 8 Page 12 Page 36 Page 40	To be Reviewed	
Horne Street School								
Location: The thirteen-acre site is	located on Horne Street at the Roosevelt Ave intersection.							
Existing Amenities & Programming		One little league field, two tennis courts, a playground area, as well as having a multi-use field and a gymnasium. The playground is very large with two great climbing apparatus and swings surrounded by a surface of wood chips.						
	Engage with both elementary schools to investigate opportunities to improve communication on monthly/seasonal activities.	-	I	Recreation & SAU	Rec and SAU Operating Budgets	Pages 39- 40	To be Reviewed	
General Maintenance Needs	Explore additional summer camps to include baseball and softball.	-	S	Recreation & SAU	Rec and SAU Operating Budgets	Page 8 Page 12 Page 36 Page 40	To be Reviewed	
	Several park areas need maintenance including fencing around the baseball field, cracks in the tennis courts, and some minor erosion issues in areas leading up to the playground.	-	S	Community Services	CS and SAU Operating Budgets	Appendix C	To be Reviewed	
Capital Projects	Additional benches in the vicinity of the playground and tennis courts would be helpful to parents and children.	-	S	Community Services	Donation	2009 MP Pages 40- 41	To be Reviewed	
Woodman School								
Location: This seventeen-acre site	e is on Towle Avenue.							

CP: Cultural Plan
I: Installations (public art)
F: Funding

Partnerships Awareness

P:

A:

: Immediate: Actions which should be undertaken in 1-2 year

S: Short: Actions which should be undertaken in 3-5 years
L: Long: Actions which will take more than 5 years to initiate and

		Arts Commission Goal(s)	Timeframe /Ongoing	Responsible Party	Funding Mechanism	Chapter Reference	Status
Existing Amenities & Programming	One baseball field for the 13-year-old Babe Ruth Division gymnasium, a gravel track around the ball field, playground				In addition, the sch	ool has a	
General Maintenance Needs	Planting of additional trees for shade.	-	S	Community Services	CS and SAU Operating Budget	Appendix C	To be Reviewed
Athletic Fields							
Shaw's Lane Ballfields							
Location: This park is located on S	Shaw's Lane off Garrison Road. There is also pedestrian acc	ess from the nei	ghborhood or	Rosanna Drive.			
Existing Amenities & Programming	It consists of a multi-purpose field, two youth softball fie storage, and bathroom facilities were constructed in 2007					ncession,	
General Maintenance Needs	Minor landscaping upkeep and general improvements to the walking trail is needed.	-	I	Community Services	CS Operating Budget	Pages 7- 8 Pages 33- 34 Page 41 Appendix	To be Reviewed
	Areas of the parking lot need repairs.	-	I	Community Services	CS Operating Budget	Appendix C	To be Reviewed
Carital Projects	A kiosk with a map would help with wayfinding.	-	S	Planning & Recreation	CIP-Wayfinding or Donation	Appendix C	To be Reviewed
Capital Projects	Additional trees would help provide shade and break up the open space.	-	S	Community Services	CS Operating Budget	Appendix C	To be Reviewed
Guppey Park Softball Field							
Location: The softball field is loca	ted off Portland Ave just south of the Dover Ice Arena.						
Existing Amenities & Programming							
Capital Projects	Install a new fence, lights, bleachers, parking areas, and the clearing of trees at the entrance.	-	Ongoing	Community Services	Cap. Reserve	Page 33 Pages 39- 40	Completed (2020)
	Improve overall site walkability between the Dover Ice Arena and Jenny Thompson Pool by creating public	-	L	Planning & Recreation	Cap. Reserve	Page 16 Page 19	To be Reviewed

CP: Cultural Plan
I: Installations (public art)
F: Funding

P: Partnerships A: Awareness I: Immediate: Actions which should be undertaken in 1-2 year
S: Short: Actions which should be undertaken in 3-5 years

L: Long: Actions which will take more than 5 years to initiate and

		Arts Commission Goal(s)	Timeframe /Ongoing	Responsible Party	Funding Mechanism	Chapter Reference	Status
	access pathways that connect all three recreational opportunities.					Page 39 Appendix B	
Sullivan Drive Ballfield and Pla	yground						
Location: This area is located at the	ne end of the cul-de-sac, with a gravel entrance drive leading	to a sizeable par	rking area				
Existing Amenities & Programming	The park contains a youth baseball field with dugouts, fu a nature trail off the parking area, and a very attractive pl					also includes	
General Maintenance Needs	Reapplication of wood chips in some areas that have become mostly sand.	-	S	Community Services	CS Operating Budget	Appendix C	To be Reviewed
Other Recreational Facilities	s						
Dover Ice Arena							
Location: This facility is located at	t the intersection of Oak Street and Portland Avenue.						
Existing Amenities & Programming While hockey is the most significant use of ice time, figure skating, learn-to-skate programs, and public skating are also supported. In the off-season, the unused sheet is rented out for a variety of purposes: dog shows, home shows, large-scale sales events, and other sporting events that can reasonably use the space. The arena includes a concession stand and pro shop.							
	Enhance the pedestrian access around the site using safety techniques such as crosswalks, flashing beacons, and/or improved sidewalks.	-	L	Community Services	Cap. Reserve	Page 11-12 Pages 18- 19 Page 39	To be Reviewed
Capital Projects	Improve overall site walkability between the Jenny Thompson Pool and Guppey Park by creating public access pathways that connect all three recreational opportunities.	-	L	Planning & Recreation	Cap. Reserve	Page 16 Page 19 Page 39 Appendix B	To be Reviewed
	Additional programs and amenities such as year-round access for open skate, curling tournaments, and exploring ways to provide discounts for City organizations, teams, and individuals should be considered.	-	L	Recreation	Rec Operating Budget	Page 8 Page 12 Page 36 Page 40 Appendix B	To be Reviewed
Cultural Recreation Projects	Construction of a restaurant at the arena with a view of the rink could be an asset.	-	L	Planning & Recreation	Public Private Partnership	Appendix B	To be Reviewed

CP: Cultural Plan
I: Installations (public art)
F: Funding

Partnerships Awareness

P:

A:

I: Immediate: Actions which should be undertaken in 1-2 year
S: Short: Actions which should be undertaken in 3-5 years

L: Long: Actions which will take more than 5 years to initiate and

		Arts Commission Goal(s)	Timeframe /Ongoing	Responsible Party	Funding Mechanism	Chapter Reference	Status
Dover Indoor Pool							
Location: This facility is in Henry	Law Park and adjacent to the Rotary Pavilion and the Child	ren's Museum o	f New Hamps	hire.			
Existing Amenities & Programming	The indoor pool contains a multi-depth, 25-yard, 6 lane per the recreation department. Locker rooms with bathroom					rovided by	
General Maintenance Needs	Regular inspection and maintenance.	-	Ongoing	Pool Committee and Community Services	CS Operating Budget	Page 34 Page 41	Ongoing
	Enhancements to the building to allow for more natural light is needed.	-	S	Pool Committee	Cap. Reserve	Page 40 Appendix B	In Progress (2027)
Capital Projects	Additional amenities such as a hot tub, toddler safe swimming areas, and upgrades to the shower area should be explored.	-	L	Recreation	Cap. Reserve	Page 40 Appendix B	In Progress (2027)
	Additional programming ideas include additional open lap times and popular pool classes such as water exercise, paddleboard yoga, and innertube water polo.	-	S	Recreation	Rec Operating Budget	Page 40 Appendix B	To be Reviewed
Jenny Thompson Outdoor Pool	l						
Location: This pool is part of Gup	ppey Park and located at the intersection of Oak Street and	Portland Avenue	·.				
Existing Amenities & Programming	There is a 50-meter outdoor pool, along with a family rec	creation/picnic a	rea, sand volle	yball court, and p	pavilion.		
General Maintenance Needs	General landscaping and maintenance.	-	Ongoing	Community Services	CS Operating Budget	Pages 7- 8 Pages 33- 34 Page 41	To be Reviewed
Capital Projects	To make this site more family friendly, the City should consider adding a toddler focused playground, upgrading the volleyball court, improved lighting, landscaping, and more shaded areas.	-	L	Recreation & Pool Committee	Rec Impact Fees	Page 40 Appendix B	To be Reviewed

CP: Cultural Plan I: Installations (public art) F: Funding

Partnerships A: Awareness

P:

Immediate: Actions which should be undertaken in 1-2 year Short: Actions which should be undertaken in 3-5 years S:

L: Long: Actions which will take more than 5 years to initiate and

		Arts Commission Goal(s)	Timeframe /Ongoing	Responsible Party	Funding Mechanism	Chapter Reference	Status
	Other family friendly suggestions include a shallow walk in area that is child safe, updated swim blocks, more chairs/hammocks, snack bar, and fire pits.	-	L	Recreation & Pool Committee	Cap. Reserve	Page 41 Appendix B	To be Reviewed
Butterfield Gym							
Location: This facility is in the Mc	Connell Center adjacent to the Library and behind City Hal	1.					
Existing Amenities & Programming	The main offices of the Recreation Department assist resprograms, or needing to speak with recreation leaders. The shower facilities. The second floor is home to Butterfield	nere are fitness ro	ooms with Cyl	oex machines, car	dio and free weight	rooms, and	
General Maintenance Needs	Improve coordination with other facilities within the McConnell Center	-	I	Recreation	Rec Operating Budget	Appendix B	Ongoing
Capital Projects	Programming improvements for this site include additional workout class options such as dancing, yoga, and Tai Chi, longer hours on weekends and at night; and more open gym time for indoor pickleball and basketball.	-	S	Recreation	Rec Operating Budget	Page 8 Pages 40- 41 Appendix B	To be Reviewed
Senior Center							
Location: This facility is in the Mc	Connell Center adjacent to the Library and behind City Hall	1.					
Existing Amenities & Programming	Offers line dancing, exercise programs, yoga, games, lunc with Cybex machines, and cardio and free weight rooms. and extended stays at a variety of locations.	heons, special ev The center also	vents, and soci has a travel de	als. Members hav partment offering	e access to the fitne g day trips as well as	ess rooms s overnight	
General Maintenance Needs	Improve coordination with other facilities within the McConnell Center.	-	I	Recreation	Rec Operating Budget	Appendix B	Ongoing
Capital Projects	Programming improvements for this site include longer hours, less expensive activities, rock climbing wall for seniors, evening workout and self-defense classes, senior parkour; wider arrange of senior day trips, and mobility scooter rentals that could be used for the day.	-	S	Recreation	Rec Operating Budget	Page 8 Page 40 Appendix B	To be Reviewed
Cochecho River Paddle Dock							
Location: Park of the waterfront p	park, the paddle dock is located on the waterfront development	ent parcel along	the Cochecho	River across from	m George's Marina.		
Existing Amenities & Programming	The public dock features a kayak/canoe launch, equipped	l with an ADA a	pproved ramp	with rollers, to fa	acilitate easy access	to the river	

CP: I: Installations (public art) F: Funding

Partnerships Awareness

A:

Immediate: Actions which should be undertaken in 1-2 year Short: Actions which should be undertaken in 3-5 years S:

L: Long: Actions which will take more than 5 years to initiate and

		Arts Commission Goal(s)	Timeframe /Ongoing	Responsible Party	Funding Mechanism	Chapter Reference	Status
General Maintenance Needs	Explore ways to expand local and regional knowledge of this resource.	-	I	Recreation	Rec Operating Budget	Page 12 Pages 39- 41	To be Reviewed
Capital Projects	Offer kayak/canoe or paddleboard rentals for visitors.	-	I	Recreation	Public Private Partnership	Page 41 Appendix B	To be Reviewed
Future Park and Facility Opp	portunities						
Pudding Hill Area "Ireland We	ll" Park						
Location: Land behind the commu	unity services building.						
Capital Projects	Support the reclamation of land behind the community services building for low-impact recreational uses such as a potential trail system that would run along the Bellamy River and eventually connect with the proposed expansion of the Community Trail.	-	L	Planning & Recreation	CIP or Grant	Appendix E	To be Reviewed

COMMUNITY FACILTIES AND UTILITIES RECOMMENDATIONS

Adopted December 15, 2009

OVERALL GOAL:

The City of Dover should strive to effectively meet the municipal, social, educational, and utility service needs of its residents and businesses in a responsible and efficient manner. When the delivery of such services is in the City's interest, consideration should be given to regional cooperation.

PUBLIC FACILITY GOAL: PLAN FOR, DEVELOP AND MAINTAIN AN EFFICIENT SYSTEM OF PUBLIC FACILITIES AND SERVICES TO ACCOMMODATE ANTICIPATED GROWTH AND DEVELOPMENT.

- Objective 1: Promote a pattern of growth and development that is sustainable and allows for cost effective delivery of services consistent with the needs of the City.
- Objective 2: Assure that the public health and safety of the City's residents are met.
- Objective 3: Program public facility improvements through a Capital Improvement Program (CIP) that is based upon the policies and actions from this Master Plan and an appropriate system of priorities.
- Objective 4: Encourage public/private cooperation in planning for and financing improvements to the City's public facilities.
- Objective 5: Encourage educational programs that use a variety of community resources including conservation lands, historic resources, community facilities and local businesses.
- Objective 6: Establish a task force to identify, evaluate and implement a formal City-wide Building Maintenance Plan that identifies and addresses maintenance issues in a cost effective and efficient manner.
- Objective 7: Consider requiring that new municipal building construction meet *LEED* certification standards and take steps to improve the energy efficiency of existing municipal buildings and operations.
- Objective 8: Encourage the Energy Advisory Committee to develop an Energy Action Plan to reduce dependence on traditional fossil fuels within municipal operations and decrease electricity and natural gas consumption.

UTILITY GOAL: PROVIDE A HIGH QUALITY, WELL-MAINTAINED SYSTEM OF PUBLIC AND PRIVATE UTILITIES THAT ACCOMMODATES FUTURE DEVELOPMENT AND IS CONSISTENT WITH THE CITY'S GROWTH POLICIES.

- Objective 1: Operate, maintain and upgrade the City's water, storm water and sewer facilities within the existing service area consistent with the health and safety needs of the City's residents at a reasonable cost in accordance with the City's operating budget and Capital Improvement Plan.
- Objective 2: Extension of utilities into areas outside existing utility service areas shall be assessed with the goal of providing efficient, cost effective services taking into consideration the secondary costs to the City (such as schools, fire, police, recreation and environmental impact).
- Objective 3: Work cooperatively with private utility companies in the planning and development of facilities to ensure that Dover's residents are properly serviced.
- Objective 4: Where practical and feasible, encourage the placement of utilities underground that allows for future expansion and long-term capacity.
- Objective 5: Program public utility improvements through a Capital Improvement Program that is based upon the policies and actions from this Master Plan and an appropriate system of priorities.

Accomplishment Summary:

Acted Upon	In Progress	To Be Reviewed	Total
65	13	0	78



Public Facility (PF)

	Goal/Action	Priority	Responsibility	Chapter Reference	Status
Goal	Goal Plan for, develop and maintain an efficient system of public facilities and services to accommodate anticipated growth and development				
Objective PF 1	Fire and Rescue				
Action PF 1.1	Seek to achieve personnel levels based upon the standards established by the City/County Managers Association in its Managing Fire Services publication.	Immediate	Fire and Rescue	Pg. 8-12	Ongoing
Action PF 1.2	Acquire emergency generators for all emergency shelters that do not currently have such equipment.	Long	Fire and Rescue	Pg. 8-12	Completed 2017
Action PF 1.3	Establish a vehicle replacement program based upon the expected life cycle of critical fire safety apparatus that is programmed into the Capital Improvements Program.	Short	Fire and Rescue	Pg. 8-12	Completed 2015
Action PF 1.4	Purchase of a new Truck One, an aerial ladder platform vehicle.	Short	Fire and Rescue	Pg. 8-12	Completed 2010
Action PF 1.5	Identify a location for, obtain through purchase or agreement that land, and build a fire training facility.	Long	Fire and Rescue	Pg. 8-12	Completed 2021
Objective PF 2	Police				
Action PF 2.1	Establish a police facility as recommended in the 2007 Space Needs Assessment, with consideration being given to re-location into existing available buildings in the downtown area or the construction of a new facility in conjunction with a potential municipal parking garage. The existing station does not meet the existing needs of the department that is "over-utilizing" available space.	Long	City Council	Pg. 21-22	Completed 2016
Action PF 2.2	Upgrade and update the department's impoundment area to provide for indoor and outdoor space for evidentiary purpose of storage and investigation. Such an area should be included as part of the new police facility.	Short	Police Department	Pg. 21-22	Ongoing

	Goal/Action	Priority	Responsibility	Chapter Reference	Status
Action PF 2.3	The department should take steps to secure the computer/network communications center and records bureau from natural or manmade events that could otherwise jeopardize the continuous operation of the department.	Long	Police Department	Pg. 22	Completed 2011
Action PF 2.4	The Capital Improvements Program (CIP) should use the AG Architects cost estimate plus historical inflation rate to more accurately reflect future costs for a new Police Station.		City Council	Pg. 21-22	Completed 2010
Objective PF 3	School Department				
Action PF 3.1	The School Board should work cooperatively with the City Council to fund the Capital Improvement Program to provide for the renovation of Horne Street School	Short	City Council and School Board	Pg. 24-29	Completed 2012
Action PF 3.2	The School Board should work cooperatively with the City Council to fund the Capital Improvement Program to provide the renovation of Garrison Elementary School	Short	City Council and School Board	Pg. 24-29	Completed 2019
Action PF 3.3	The School Board should work cooperatively with the City Council to fund the Capital Improvement Program to provide the renovation of Dover High School and Career Technical Center	Intermediate	City Council and School Board	Pg. 24-29	Completed 2018
Action PF 3.4	The School Department should develop a detailed maintenance plan for all schools that covers the electrical, plumbing, heating, and telephone systems. Funding dedicated to the maintenance of the buildings and its systems should be included in each operating budget.	Intermediate	School Board	Pg. 24-29	In Progress (2022)
Objective PF 4	Public Library				
Action PF 4.1	Replace the slate roof	Short	City Council	Pg. 31-35	In Progress (2022)
Action PF 4.2	Add parking to reduce congestion	Short	City Council	Pg. 31-35	Completed 2018

	Goal/Action	Priority	Responsibility	Chapter Reference	Status
Action PF 4.3	Add Air Condition	Intermediate	Community Services	Pg. 31-35	Completed 2019
Action PF 4.4	Do general maintenance internal walls/ceilings and external brick	Short	Library and Community Services	Pg. 31-35	Ongoing
Action PF 4.5	Update Space Needs for the space to allow for 21st Century uses	Long	Library	Pg. 35	Completed 2019
Objective PF 5	City Hall				
Action PF 5.1	The City should develop a detailed maintenance plan for City Hall that covers the electrical, plumbing, heating, and telephone systems. Funding dedicated to the maintenance of the building and its systems should be included in each operating budget.	Intermediate	Community Services	Pg. 36-37	In Progress (2022)
Action PF 5.2	A coordinated analysis should be undertaken of the Library, McConnell Center and City Hall to identify common issues and service arenas in order to best utilize the significant space that is concentrated in this area of the City in an effort to best meet the expanding and changing needs of the citizens of Dover.	Intermediate	Planning	Pg. 35	In Progress (2022)
Action PF 5.3	The City should work to implement the recommendations of the Space Needs Assessment as funding allows. This includes the upgrades to the mechanical and electric systems as outlined by the consultants.	Short	City Council	Pg. 36-37	Completed 2018
Action PF 5.4	The City should relocate the Police Station out of City Hall into a downtown location, consistent with the recommendation contained in the Police Department section.	Short	City Council	Pg. 36-37	Completed 2016
Action PF 5.5	Renovations to City Hall should be done in a manner that respects the historic nature of the structure so that the building will retain its historic integrity.	Long	City Council	Pg. 36-37	Ongoing
Objective PF 6	McConnell Center				

	Goal/Action	Priority	Responsibility	Chapter Reference	Status
Action PF 6.1	The City should consider renegotiating existing lease agreements to include a more realistic lease charge for capital projects and make sure that all future lease agreements follow suit. All tenants, including City tenants, should be required to pay the capital portion of the lease fee so that there is adequate funding in the future to pay for capital needs.	Short	Recreation	Pg. 41	Ongoing
Action PF 6.2	A coordinated analysis should be undertaken of the Library, McConnell Center and City Hall to identify common issues and service arenas in order to best utilize the significant space that is concentrated in this area of the City in an effort to best meet the expanding and changing needs of the citizens of Dover	Intermediate	Planning	Pg. 35	In Progress (2022)
Action PF 6.3	The City should develop a detailed maintenance plan for the McConnell Center that covers the electrical, plumbing, heating, and telephone systems. Funding dedicated to the maintenance of the building and its systems should be included in each operating budget.	Short	Community Services	Pg. 41	In Progress (2022)
Action PF 6.4	The roof sections on the building should be replaced as soon as deemed necessary according to the selected bid received from the roofing contractor	Short	Community Services	Pg. 41	Completed 2015
Objective PF 7	Community Services – Solid Waste				
Action PF 7.1	One half of all recycling center generated revenues should be set aside in an established fund for use by the Solid Waste Coordinator for major recycling related purchases upon approval by the Solid Waste Committee.	Short	City Council	Pg. 47-48	Ongoing
Action PF 7.2	A subcommittee should be formed to study all other available means of offsetting rising solid waste collection and disposal costs including alternate solid waste/recycling programs.	Intermediate	Solid Waste Advisory	Pg. 47-48	Completed 2010
Action PF 7.3	The Integrated Waste Management Plan should be updated every five years, with special attention paid to the life expectancy of the Turnkey Landfill.	Short	Community Services	Pg. 47-48	N/A

	Goal/Action	Priority	Responsibility	Chapter Reference	Status
Action PF 7.4	Continue to increase the varieties of recyclable material accepted at the recycling center.	Short	Community Services	Pg. 47-48	Ongoing
Action PF 7.5	Improve on the city-wide recycling rate of 52% by finding more ways of making recycling easier.		Community Services	Pg. 47-48	Ongoing
Action PF 7.6	Find a suitable location in the city to compost residential yard waste and chip brush.		Community Services	Pg. 47-48	Completed 2012
Objective PF 7	Community Services – Fleet Services				
Action PF 7.1	Update existing fleet management software with a more current version.	Short	Community Services	Pg. 49 -50	Completed 2013
Action PF 7.2	Maintain a consistent and appropriate level of vehicle replacement funds.	Long	Community Services	Pg. 49 -50	Ongoing
Action PF 7.3	Initiate fuel savings measures with economical, fuel efficient vehicles.	Short	Community Services	Pg. 49 -50	Ongoing
Action PF 7.4	Explore the use of alternative fuel vehicles that utilize fuels such as compressed natural gas (CNG), ethanol, and biodiesel. This could be a regional effort with a shared distribution facility.	Short	Community Services	Pg. 49 -50	Ongoing
Action PF 7.5	Institute a City-wide idling policy for all City vehicles and personnel.	Intermediate	Community Services	Pg. 49 -50	In Progress (2022)
Objective PF 8	Community Services – Facilities and Grounds				
Action PF 8.1	The current offices for the Facilities, Grounds and Cemeteries Division are sub-standard and a new or replacement facility should be considered a priority. A new building in Pine Hill Cemetery should be examined. This building could house the administrate offices and maintenance storage space for the equipment. Another option that should be considered is moving the operations to the Public Works facility on Mast Road. This is the potential for savings in operational costs by being located with the other Community Services personnel	Long	Community Services	Pg. 51-52	Completed 2020

	Goal/Action	Priority	Responsibility	Chapter Reference	Status
Action PF 8.2	The City should develop a detailed maintenance plan for all City buildings and facilities that covers the electrical, plumbing, heating, and telephone systems. Funding dedicated to the maintenance of each building and its systems should be included in the City's operating budget.	Intermediate	Community Services	Pg. 51-52	In Progress (2022)
Action PF 8.3	The Facilities, Grounds and Cemeteries Division should develop an assessment of the physical condition of each building and facility that it is responsible to maintain. One of the first steps would be to document baseline information for each facility, including the age of the facility, construction history, any renovations done on the facility, maintenance history, and a list of issues or problems with the facility. Each facility should be analyzed to determine its useful life and a maintenance schedule should be developed with the goal of extending the life of the facility.	Short	Community Services	Pg. 51-52	Completed 2021
Action PF 8.4	The City should conduct a study to determine how many years the remaining space in Pine Hill Cemetery will meet the needs of the citizens, so that it can start looking for additional cemetery space or developing a plan to more efficiently utilize the existing cemetery space.	Short	Community Services	Pg. 52	Completed 2019
Action PF 8.5	The City should develop a tree replacement program in the cemeteries to insure that new trees are planted to replace those trees that are lost due to disease or weather.	Long	Community Services	Pg. 51-52	Completed 2020

64

Utilities (U)

	Goal/Action	Priority	Responsibility	Chapter Reference	Status	
Goal	Provide a high quality, well-maintained system of public and private utilities that accommodates future development and is consistent with the City's growth policies.					
Objective U 1	Water System					
Action U 1.1	Reconstruction of the wellhead buildings, space is very limited, address the issue of no containment for chemicals, separate room for chemicals, electrical services are out of code, energy efficiency's, and standby power	Short	Planning	Pg. 4,30	In Progress (2022)	
Action U 1.2	Improve security of the water system against potential intruders and threats.	Short	Community Services	Pg. 54 - 61	Ongoing	
Action U 1.3	Update the distribution system mapping, the majority of our plans are 20 years old and the city will be losing the institutional knowledge over the next 10 years	Ongoing	Community Services	Pg. 54 - 61	Ongoing	
Action U 1.4	Upgrade on the hydraulics' program, the current program is a dos base, and needs to be a windows base software	Ongoing	Community Services	Pg. 54 - 61	Ongoing	
Action U 1.5	Continue with replacement of mains due to maintenance issue or potential looping or prior to or injunction with road projects	Ongoing	Community Services	Pg. 54 - 61	Ongoing	
Action U 1.6	Continue the ground water exploration program to identify potential future water sources. As Dover continues to grow and develop the number of potential new well locations dwindles. A public water supply well requires the protection of all land within a 400 foot radius around the well. Often times this requires the cooperation of multiple landowners willing to sell or provide protective easements on their property.	Ongoing	Community Services	Pg. 59	Ongoing	

	Goal/Action	Priority	Responsibility	Chapter Reference	Status
Action U 1.7	The City has a good supply of water at present; however, maintaining good water quality is of utmost importance. Acquisition of undeveloped property or conservation easements of land within the recharge area of municipal wells is a very effective way to protect water quality. It also preserves the rural character of the City while providing wildlife habitat and recreational opportunities for residents.	Short	Planning and Community Services	Pg. 59	Completed 2013
Action U 1.8	Investigate the feasibility of instituting a program of life-cycle costing for all Water Division assets to determine the annual expenditures required to maintain an efficient system of water service to the citizens of Dover.	Short	Community Services	Pg. 54 - 61	In Progress (2022)
Action U 1.9	Based upon the results of the life-cycle costing program, prioritize and schedule the repair, maintenance, and, when necessary, the construction of those water facilities as part of the City's capital improvement planning process.	Intermediate	Planning and Community Services	Pg. 54 - 61	In Progress (2022)
Action U 1.10	Seek opportunities to implement the recommendations of the Seacoast NH Emergency Interconnection Study, creating permanent connections to neighboring water systems which allow one another to supply water during an emergency.	Ongoing	City Council	Pg. 54 - 61	Ongoing
Action U 1.11	Create an emergency conservation ordinance, which may be implemented during period of severe drought in order to conserve water to the greatest extent possible.	Intermediate	City Council	Pg. 54 - 61	Completed 2018
Action U 1.12	Obtain State certification of all employees of the division.	Long	Community Services	Pg. 54 - 61	Ongoing
Objective U 2	Sewer System Upgrade sewer mains based on their rating set forth in the GIS	I			Omeraine
Action U 2.1	database.	Ongoing	Community Services	Pg. 63 - 70	Ongoing
Action U 2.2	Continue the City's program for correcting inflow/infiltration (I/I) problems into the sewer system. The purchase of multiple flow meters will help in isolating the major sources within the system.	Ongoing	Community Services	Pg. 70	Ongoing

	Goal/Action	Priority	Responsibility	Chapter Reference	Status
Action U 2.3	Investigate the feasibility of instituting a program of life-cycle costing for all Sewer Division assets to determine the annual expenditures required to maintain an efficient system of sewer service to the citizens of Dover. Currently Leighton Way and Varney Brook pump stations should be addressed.	Short	Community Services	Pg. 63 - 70	Ongoing
Action U 2.4	Based upon the results of the life-cycle costing program, prioritize and schedule the repair, maintenance, and, when necessary, the construction of those sewer facilities as part of the city's capital improvement planning.	Ongoing	Planning and Community Services	Pg. 63 - 70	Ongoing
Action U 2.5	Address the sewer maintenance preventative maintenance program requirements for cleaning and TV inspection, and the staff to conduct the maintenance activity.	Ongoing	Community Services	Pg. 63 - 70	Ongoing
Action U 2.6	Obtain software to assist staff on addressing capacity problems in the system.	Long	Community Services	Pg. 63 - 70	N/A with I n I work
Action U 2.7	Continue with illicit removal program.	Ongoing	Community Services	Pg. 70	Ongoing
Action U 2.8	Obtain State certification.	Short	Community Services	Pg. 63 - 70	Ongoing
Objective U 3	Stormwater System				
Action U 3.1	Inventory and grade each storm water pipe in the system, with the analysis concentrating in the downtown core areas.	Short	Community Services	Pg. 71-74	In Progress (2022)
Action U 3.2	Include in the CIP process to purchase a rubber tire excavator to clean swales, ditch lines, and retention ponds.	Short	Community Services	Pg. 71-74	Completed 2012
Action U 3.3	Include in the next budget cycle to include three additional staff for maintenance activities for the storm water utility	Short	City Council	Pg. 71-74	Not Recommen ded 2010 City Council
Action U 3.4	Continue educating City staff and management, local Board and Commission members, and City Council members	Ongoing	Community Services	Pg. 71-74	Ongoing
Action U 3.5	Once EPA announces the requirements for a new MS4 permit, the City will need to prepare and submit a five year action plan for the Storm Water program.	Short	Community Services	Pg. 71-74	Ongoing

	Goal/Action	Priority	Responsibility	Chapter Reference	Status
Action U 3.6	Staff will need to update the City's Storm Water Management Plan in order to conform to the new EPA regulation requirements.	Intermediate	Community Services	Pg. 71-74	Completed 2015/2020
Action U 3.7	Continue outreach and education efforts in the community regarding what the adverse impacts to surface and ground water resources that storm water runoff can have; and what steps citizens can take to minimize those impacts.	Ongoing	Community Service	Pg. 71-74	Ongoing
Action U 3.8	The City should consider the establishment of a Storm Water Utility to generate funding for the construction and maintenance of the storm water system.	Short	City Council	Pg. 71-74	In Progress (2022)
Action U 3.9	Continue participation in the Seacoast Storm Water Coalition working with neighboring communities on common aspects of storm water management to leverage financial and intellectual resources.	Ongoing	City Council	Pg. 71-74	Ongoing
Action U 3.10	Implement recommendations of the Berry Brook Watershed Management Plan.	Intermediate	Community Services	Pg. 71-74	Completed 2014
Objective U 4	Private Utilities				
Action U 4.1	On at least an annual basis communicate with each of the City's private utilities to determine their plans for any service changes or changes to their existing infrastructure to ensure that it is consistent with this Master Plan. At this time the City could also provide appropriate information to the utilities about its plans or other issues of concern.	Long	Community Services	Pg. 77-81	Ongoing
Action U 4.2	The City should request that Unitil Corporation provide more detailed information on the existing gas system to assist the City in its design and planning efforts.	Short	Community Services	Pg. 77-81	Completed 2013
Action U 4.3	All new utility lines installed in Dover should be placed underground to eliminate the unsightly poles placed along roadways. When older utility poles are replaced, the old poles should be promptly removed.	Short	City Council and Planning Board	Pg. 77-81	Ongoing

	Goal/Action	Priority	Responsibility	Chapter Reference	Status
Action U 4.4	The City should develop a comprehensive right-of-way management ordinance as it relates to the location and licensing of utility placement in the City rights-of-way.	Long	City Council	Pg. 77-81	Completed 2018