## Peter's Marsh Brook Visual Reference Guide

Arial Photo 1980




Satellite Photo 2003

Hand sketch drawn for me by a someone whom said that there were originally 3 basic gullies in that valley back there, and that they (with bulldozers) filled in the <u>middle one</u> with the fill from where the Stackpole Pond is now.

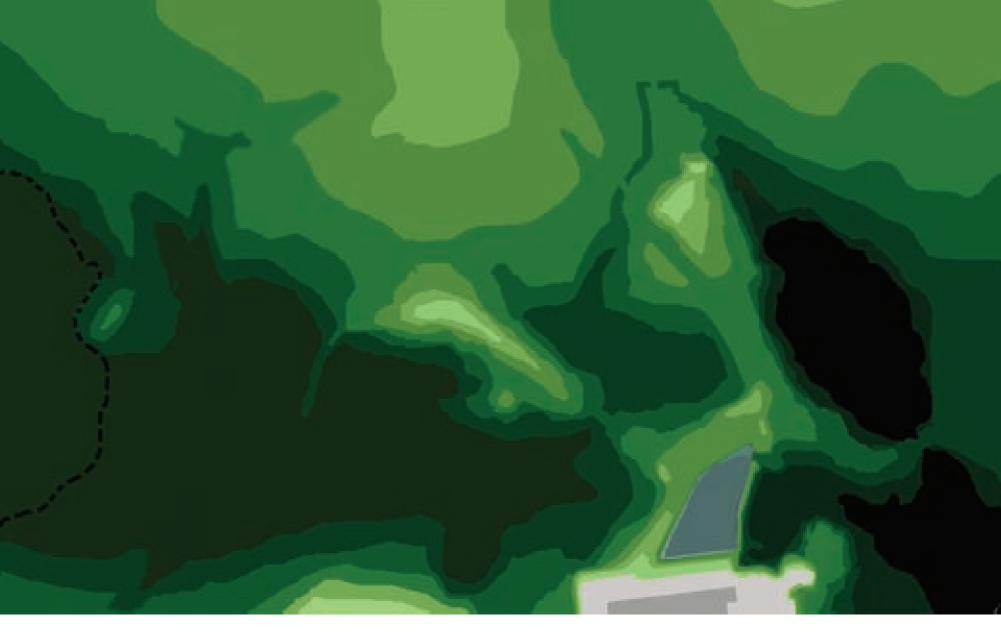
Pre-Stackpole Pond (early 70's?)

2

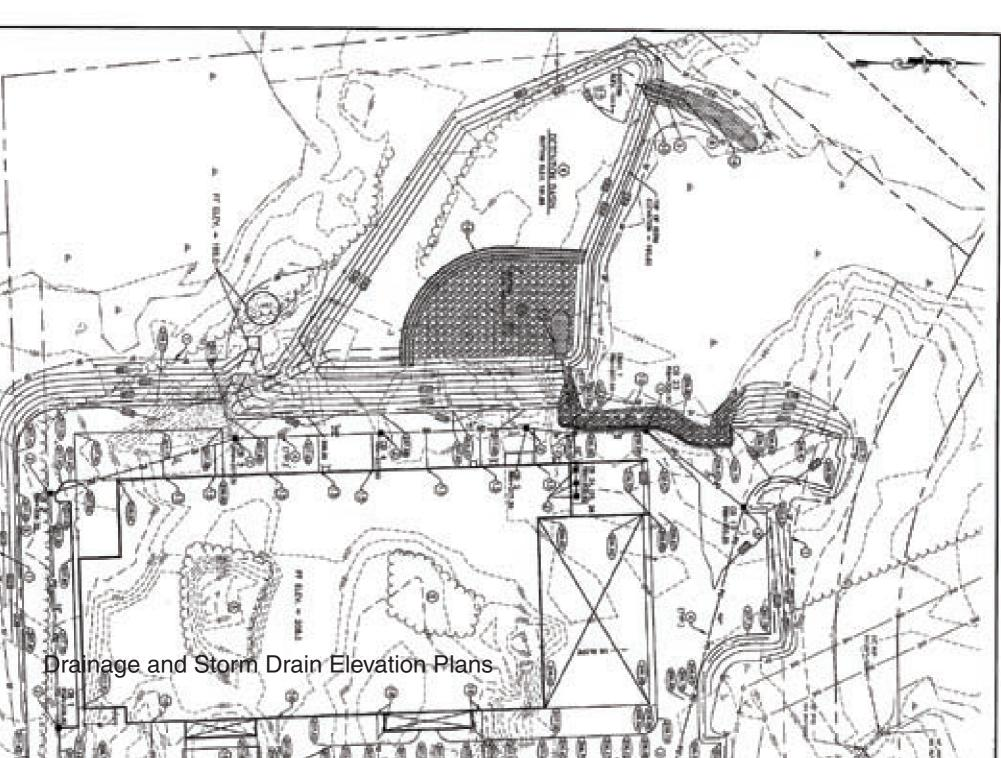
3



Post-Stackpole Pond



2003 - 2005 (Home Depot, but not yet Target)



Elevation lines clarified by adding color

